

Municipal Fire Management Plan

2018-2021

Version 4.0 October 2018



Authorisation and Endorsement

Baw Baw Shire Council is the custodian of this Municipal Fire Management Plan (MFMP), as a sub plan of the Municipal Emergency Management Plan (MEMP).

This MFMP has been produced by the Municipal Fire Management Planning Committee (MFMPC) pursuant to Section 20 of the *Emergency Management Act 1986* (EM Act) and will be deemed to fulfil Section 55A of the *Country Fire Authority Act 1958* (CFA Act).

Version Control

Version	Date	Brief Description of Changes
Version 1.0	31/10/2011	Document creation
Version 2.0	11/04/2013	Inclusion of structural fire and fires involving chemicals. ABS and fire history updates.
Version 2.1	11/08/2015	Reviewed Plan updated.
Version 2.2	05/11/2015	Reviewed Plan Adopted
Version 2.3	10/11/2016	Reviewed Plan
Version 3.0	29/11/2016	Plan endorsed by MEMPC
Version 4.0	17/10/2018	Reviewed Plan

The Baw Baw MFMPC has made every effort to ensure the accuracy of the information contained within this plan.

Any inaccuracies or omissions should be notified to:

Coordinator Emergency Management (MERO/MFPO)

Baw Baw Shire Council

Toll Free: 1300 BAW BAW (1300 229 229)

Email: emergency.management@bawbawshire.vic.gov.au

Postal Address: PO Box 304, WARRAGUL VIC 3820

Table of Contents

Part 1 – Introduction	6
Introduction to Fire Management	6
Planning Process	7
Period of Plan	7
Stakeholder Analysis, Community and Organisational Engagement Process	7
Part 2 – Engagement and Communications	8
Part 3 – Summary of Environmental Scan	9
Location and Land Managers	9
Economy	10
Natural Resources	10
Baw Baw Shire Community Profile	11
Climate	11
The impacts of Climate Change	11
Baw Baw Fire History Summary	13
Planning Priorities (Values)	14
Part 4 – Fire Management Objectives	
Plan Aim	16
Plan Objectives	16
Plan Outcomes	17
Links to Other Plans	18
Links to Organisations	18
Part 5 – Fire Management Risk Strategies	18
Bushfire Treatments	19
Structure Fire Risk Treatments	20
Fires Involving Chemicals Risk Treatments	21
Part 6 – Improvement, Plan Reporting and Review Process	23
Audit Plan	23
Plan Review and Update	23
Attachment A-1 Register of Assets at Risk - Bushfire	
Attachment A-2 Register of Assets at Risk – Structure Fire Fire	38

Attachment A-3 Register of Assets at Risk – Fires Involving Chemicals	45
Attachment B-1 – Hazard Trees Identification (Electricity Safety Act 1998)	46
Attachment B-2 – Community Information Guides - Bushfire	52
Attachment B-3 – Neighbourhood Safer Places/Place of Last Resort	53
Attachment B-4 – Community Fire Refuges	54
Attachment C – Maps	55
Map 1: Baw Baw Shire Bushfire Management Overlay	56
Map 2: Baw Baw Shire: Road Classification	57
Map 3: Human Settlement (Assets at Risk - Bushfire)	58
Map 4: Economic (Assets at Risk - Bushfire)	59
Map 5: Cultural/Heritage (Assets at Risk - Bushfire)	60
Map 6: Environmental (Assets at Risk - Bushfire)	61
Map 7: Baw Baw Shire Fire Infrastructure	62
Attachment D – Links to other plans	63
Attachment E – Fire Access Roads	65
Attachment F – Static Water Supplies	66
Attachment G – Fuel Management Break Systems	67
Attachment H – MFMPC Membership and Stakeholder Distribution List	71
Attachment I - Glossary	72
Attachment J – Acronyms	76
Attachment K – References	77

Part 1 - Introduction

Introduction to Fire Management

The underlying basis of fire management is the protection and preservation of life, property and the environment. Within this context there are three fire risk elements for communities in the Baw Baw municipality;

- bushfire or grassland fire;
- structure fire; and
- fires involving chemicals.

The purpose of the MFMP is to articulate the planned and coordinated implementation of measures designed to;

- minimise the occurrence of fire;
- mitigate the effect of fire; and
- the planned use of fire for a variety of purposes.

An important aspect of implementing the MFMP is to engage the community to obtain a valid influence in the fire management planning process. It ensures that the Baw Baw MFMP responds to the community's needs, values and risks.

Bushfire

The Baw Baw municipality is a fire prone environment dictated by a climate of wet winters and hot dry summers. Fire management needs to be conducted with an understanding of both the role fire plays, the threats it can pose to life and property, in biodiversity maintenance and the management of our parks and forests.

Bushfires are a vital part of our natural environment, driving regeneration and maintaining the health of species and ecosystems. The combination of drought, climate change and unnaturally high fuel loads have created an unprecedented bushfire risk. Recent times have seen a dramatic increase in the number, size and severity of bushfires in Victoria.



Photo: G Pike - Aberfeldy-Donnelley's Fire; Friday 18 January 2013

Structure Fire

Structure fire is a hazard directly relating to surroundings that are manmade and provide the setting for human activity. Structure fire can lead to impacts on the following building types:

- residential
- industry
- commercial

- infrastructure
- public assembly
- public accommodation
- healthcare and special accommodation
- agriculture
- marine

Structure fires occur regularly through the year with fires at residential properties being the most common.

Fire Involving Chemicals

A chemical fire involves the actual ignition of a hazardous material in sufficient quantity to pose a danger/threat to life, economy, environment and services to the community. A chemical fire may occur during manufacture, use, handling, transport or storage.

Whilst there is little documented history of chemical caused fires in Baw Baw Shire, there have been occurrences of fires involving chemicals. These fires are more complex to manage and control due to the potential for toxic fumes, damaging environmental runoff, and the possibility of increased or erratic fire behaviour.

Planning Process

This MFMP includes the other elements of fire risks, of structural fire and fires involving chemicals. This plan addresses the mitigation of, response to and recovery from fire emergencies within the municipality and has been development by the Baw Baw MFMPC.

The MFMP is not designed to be a duplication of existing plans, rather to consolidate and coordinate the significant range of plans that exist within Baw Baw Shire that relate to fire.

Period of Plan

This plan has been endorsed by the Baw Baw Municipal Emergency Management Planning Committee (MEMPC) on the recommendation of the Baw Baw MFMPC for a period of three years, commencing as of the date of adoption by Baw Baw Shire Council.

Stakeholder Analysis, Community and Organisational Engagement Process

Fire safety is a shared responsibility between individuals, the community, government agencies, private sector and non-government organisations and requires a collaborative approach. All stakeholders are given the opportunity to contribute to fire management planning and undertake appropriate action to address the risk of fire.

Part 2 outlines the process undertaken in relation to community and stakeholder engagement.

Part 2 – Engagement and Communications

Version 1.0 of this plan was made available for comment via the Baw Baw Shire Council website for a period of three months in early 2012 and was on display at the Lardner Park Farm World in February that same year. No formal submissions were received.

Version 3.0 introduced the inclusion of structure and chemical fire hazards in the plan. This drove the MFMPC to determine that a more rigorous process of engaging with communities, business and organisations is to be undertaken. This being an important aspect of implementing a full MFMP so that all stakeholders have a valid influence in the fire management planning process and that the MFMP responds to the broader community needs, values and perceived risks.



Noojee Evacuation Exercise 2011: Photo provided by the Fire Services Commissioner, Victoria

Part 3 – Summary of Environmental Scan

Location and Land Managers

Baw Baw Shire is located in West Gippsland, approximately 120 km east of Melbourne and covers approximately 4,027 square kilometres of high-quality farmland and woodlands and also has the closest snow fields to Melbourne.



Table 1. Land Managers (Source: DELWP PLM25 GIS dataset)

Land Managers	% of MFMP Area	Area (ha)
National Parks Act & Nature Conservation Reserves	6.94	27,982
Other Conservation Reserves	1.13	4,574
State Forest	46.88	189,008
Other Public Land	2.69	10,829
Leased Plantation	1.28	5,169
Freehold	40.96	165,146
Mount Baw Baw Alpine Resort (UNINC)	0.11	434
Total	100	403,142

Economy

Baw Baw Shire is known for innovation in manufacturing, design and agribusiness. It is home to a major dairy sector, some of Australia's leading hydroponics and agribusiness companies, and innovative food processing companies.

Industry sectors which contribute significantly to Baw Baw Shire's output include manufacturing, construction and agriculture. The health care and social assistance, agriculture and education and training industry sectors are the largest employers in the municipality.

Economic Infrastructure

Drouin is at the western end of a 190 km major population corridor. This corridor from Drouin, through the Latrobe Valley to Sale and Bairnsdale is well serviced by a freeway link to Melbourne.

The significant growth being experienced in Baw Baw Shire, being among the fastest growing municipalities in the State, is driving the need for upgrades to main transport corridors, particularly in rural-urban interface areas where more people are moving for the lifestyle but still work in metropolitan Melbourne.

Water Storage Facilities - There are two water storage areas located within the municipality. These include the Tarago Reservoir and Thomson Dam. The Thomson Dam is currently used for water harvesting operations for metropolitan Melbourne. Local water supply catchment areas include the Blue Rock Dam and Moondarra Dam.

Road Transport - Milk tankers, timber logging trucks, trucks carrying dangerous/hazardous goods and school and tourist buses traverse the many rural roads as well as the Princes Freeway/Highway.

Gas and Oil Transmission - Approximately 60% of Australia's crude oil is transmitted from off shore platforms via steel pipes through the municipality to Hastings. Pumping stations are located at Westbury and Tanjil South.

Rail Transport - A regular passenger rail service operates between Melbourne and Traralgon. This is augmented by a Melbourne - Gippsland bus service.

Natural Resources

Baw Baw Shire is located in undulating countryside between the Baw Baw Plateau and the Strzelecki Ranges. The Shire varies in vegetation cover and comprises of well-developed fertile pasture land in the central and southern areas and has extensive tracts of forest in the northern ranges.

Mount Baw Baw, the Tarago and Thomson Rivers, Blue Rock Dam, Toorongo Falls Reserve, Glen Nayook, the Ada Tree, Mount Worth, Moondarra and Tarago Reservoirs are just some of the natural wonders the Baw Baw Shire boasts.

A substantial forestry industry operates within the municipality and includes both plantation and Crown Land production of hard and soft wood timbers which are used for both milling and paper production.



Baw Baw Plateau

Baw Baw Shire Community Profile

Current statistics about the Baw Baw municipality demography is available at the Baw Baw Shire Council website's REPLAN page at www.communityprofile.com.au/bawbaw/trends/population. Statistics include information on the;

- built environment;
- Socio-economic Indexes for Areas (SEIFA);
- population; and
- employment.

Climate

The climate of Baw Baw Shire is temperate and seasonal, where a high annual rainfall can be around 1070mm. Mean maximum temperatures in lower areas range from 24 °C in January to 15 °C in July. In the highlands of the Baw Baw Plateau, temperatures range from a maximum of 18 °C to a minimum of 8 °C. However, in winter, mean minima in these areas can be as low as -4 °C, leading to snowfall between June and November.

The impacts of Climate Change

Baw Baw Shire sits within the Victorian Government's 'West Gippsland Region (Climate Change Profile) and is known to be a part of Australia's Southern Slopes (Victoria East).

Temperatures have increased over the past century, with the rate of warming higher since 1960. This has seen over the past 100 years a global surface air temperature rise by almost 1°C. Our climate has varied throughout history, although it is the long-term average that is changing. This is due to human activity through our release of greenhouse gases from the burning of fossil fuels, land use change and agriculture. Atmospheric concentrations of carbon dioxide are now more than 40% higher than they were before industrialisation.

Changes in climate will have a range of impacts on our natural environment, tourism, water resources, community health, infrastructure and primary production. The frequency and intensity of bushfires will also increase, with the richness of our biodiversity and the health of our community and landscapes being affected.

Natural environment impacts - The impacts climate change can have on the natural environment can be quite extensive. It can amplify existing threats to flora and fauna, change habitat and change the dynamics of invasive species.

Water - Decreases in rainfall and higher evaporation rates will mean less soil moisture and less water for rivers. Our demand for water may also increase as a result of warmer temperatures and as our population grows. Therefore, our need to use water more efficiently will be even

greater. Greater bushfire activity could temporarily contaminate water catchments with sediments and ash.

Farms and primary production - Climate change will have both positive and negative impacts on the types of crops we grow and the productivity of our primary production systems. Any reduction in rainfall will place most farms under stress, particularly when linked to higher temperatures. Some impact studies have been carried out, and have identified;

- increased heat stress on dairy cattle, reducing milk production;
- · increased frequency and duration of extreme drought;
- inadequate winter chilling for some fruit trees, which may reduce fruit yield and quality, however, higher temperatures are likely to reduce the risk of damaging winter frosts for other crops;
- in viticulture, higher temperatures are likely to reduce grape quality;
- less soil moisture, resulting in soil erosion; and
- habitat fragmentation, weeds and pest animals.
- Variability on vector-borne diseases (see Bulletin of World Health Organisation 2000 78, 'Climate Change and Vector-Borne Diseases: A regional analysis', A Githeko, S Lindsay, U Confalonieri, J Patz, World Health Organisation, p 1136-1147).

Other climate change impacts such as heavy rains and winds from storm events will also contribute to crop damage and soil erosion.

Communities - There are many community health impacts that can arise from climate change. As global temperature levels rise, it will increase the frequency and magnitude of heatwaves. These heatwaves can lead to prominent fire weather, more stress on health and emergency services, more heat-related deaths, particularly among the elderly and disadvantaged, it can lead to mental health effects and changes in disease occurrence.

Climate change can also result is more extreme weather events such as flash flooding and bushfires. These events have significant impacts on the community and community health. We need to understand and consider these risks to be able to minimise the risk. The availability and cost of insurance may also change as a result of extreme events.

Alpine - Climate change is expected to result in shorter, drier winters which have significant impacts on Victoria's unique alpine region and the plant and animal species that live there, many of which are already endangered. Species, such as the Baw Baw Frog will have nowhere to retreat to as the climate warms. Reductions in snow cover, increased risk of bushfires and invasion of weeds and other pests will also have significant impacts. The alpine resort of Mount Baw Baw is an important economic driver for the local region. Previous research by CSIRO indicates that alpine areas are likely to experience shorter snow seasons and decreased natural snow cover, although with snowmaking the alpine resorts will have enough snow for snow activities until at least 2020. Lower elevation resorts like Mount Baw Baw are particularly vulnerable.

Tourism impacts - Climate change can increase threats to tourism infrastructure, can cause damage to popular environmental sites and can cause risks to tourists who may be unfamiliar with conditions.

Baw Baw Fire History Summary

Bushfire

The majority of bushfires in Baw Baw occur in grass or low scrub (around 85.8%) with 43.1% of all bushfires being contained to one hectare or less in size. The known top ignition factors are:

- Unattended and inadequate control of open fires 20.4%
- Deliberately lit fires 12.6%
- Lightning 13.2%

Approximately 59% of Baw Baw is made up of Public Land (including Mount Baw Baw Alpine Resort and lease plantations), while some 41% is privately owned.

Significant bushfires in the last decade are detailed below:

Year	Size	Event
2003	750Ha	Stolls Road fire.
2004	2,697Ha	Blue Rock fire.
2006	15,000Ha	Moondarra fire burnt State forest, National Park, private property and
		plantations.
2006	600Ha	more than 600 hectares were burnt south west of Erica.
2009		Black Saturday Fires. Heavy losses both life and property throughout the State.
2013	86,840Ha	Aberfeldy- Donnelley's fire. Losses included one person deceased, 21 homes, 54
		sheds/outbuildings, 17 vehicles and 170 livestock.
2014		Westbury, Drouin West and Neerim South
2018	243Ha	McDonalds Track, Seaview plantation/bushfire.

Structure Fire

During the financial year periods of 2000/2001 to 2010/2011, the average number of structure fires was 31 per financial year, or 8.6 structure fires per 1,000 head of population. During this period residential house and residential garage fires made up 66.2 % of all structure fires. For all other types of structure fires (e.g. livestock production, general storage, manufacturing, commercial) each recorded less than 20 incidents over the 11-year period.

A breakdown of estimated total loss from preventable residential fires in District 9 in 2017 amounted to \$643,5100.



Fires involving Chemicals

During the financial year periods of 2000/2001 to 2010/2011 no fires involving chemicals were recorded by CFA in Baw Baw.

Planning Priorities (Values)

The priorities or "values" for fire management in Baw Baw Shire are:

- protection and preservation of life is paramount;
- protection of residential property as a place of primary residence;
- protection of critical infrastructure and community assets that support community resilience;
- protection of assets supporting individual livelihoods and economic production that supports individual and community financial sustainability; and
- protection of environmental and conservation values that consider the cultural, biodiversity, and social values of the environment.

These priorities are consistent with Gippsland regional and State fire management policies and plans.¹²

Future Fire Management

An analysis of the environmental scan concluded the following context and future implications for fire management:

Context

Continuing population growth in Warragul and Drouin is driven by a number of factors including strong population growth in Melbourne, housing affordability, and improved transport infrastructure to major employment centres in Melbourne.

In balancing urban growth pressures surrounding towns Council is taking action to manage growth including delivering an up-dated planning scheme, structure plans for major towns, direction for urban and rural sustainability, subdivision guidelines and planning policy.

Bushfire planning provisions were implemented from 2012 onwards – with a focus on protection of human life.

Median age for residents' is 40 with 30.1% of the population being over 55 years. The prediction is that the population will continue to age with people living longer and retirees moving to the area.

Bushfires have immediate and long-term psychological impacts on individuals and communities, including anxiety, fatigue and financial stress.

Implications for future fire management

"Tree change" trend to semi-rural lifestyles means more lives and assets are at risk from bushfires. The value of assets has also increased dramatically with rising property values and investment.

Ongoing development of the urban rural fringe. These interface areas are more vulnerable with increased risk of ember attack. Need for buffer zones and preventative burning.

Decreasing mobility and ability to prepare and defend properties against bushfire.

Decreasing mobility also raises vulnerability in structure fires.

Evacuation issues during a major bushfire: require designated roads protected to aid with evacuation and emergency services access. CIGs and NSP/PLR will all require a greater commitment to community engagement.

..... 51.51.59/ 255

¹ IFMP strategy 2009

² <u>Building new foundations - Fire Services Commissioner, Victoria</u>

Context
Lower social economic population group less likely to look after themselves or to maintain fire safe properties, may result in greater risk for occupant and fire services. Likely to increased level of dependency on EM agencies.
Structure fires predominately occur in "Residential

Disadvantaged less likely to have the capacity or resilience to live in higher risk areas, respond or recover from a bushfire. Hence a greater demand for 'targeted' community engagement. However, a range of communities are actively engaged in community planning processes and there is evidence that those communities have developed higher levels of capacity and resilience.

Implications for future fire management

Structure fires predominately occur in "Residential year-round use" properties (59.6%) followed by "Residential garages" (6.6%)

Continuation of CFA's corporate and regional home fire safety education programs.³

In 2016 occupied private dwellings totalled 17,647

The Shire has a major west-east transport corridor along the Princes Hwy of both road and rail; with the Princes Hwy being the main supply route to Melbourne in the west and NSW in the east.

In addition, much of the state's infrastructure assets pass through the municipality, including those related to water, power, gas and oil.

Tourism and its associated service industries and agriculture are particularly vulnerable to the impact of bushfires. Loss or closure of tourism icons i.e. Mount Baw Baw Alpine Resort will result in high economic losses – could be devastating for remote settlements.

It is a high priority to minimise any impact on or disruption to the Princes Hwy during and after any bushfire event.

The maintenance of, or timely re-instatement of essential services infrastructure is a high priority in the event of a bushfire.

Require an integrated approach by owners and managers for bushfire prevention, preparedness, response and recovery to ensure the preservation of essential services and safe routes for supply, evacuation and emergency services workers.

Most of the Shire's biodiversity value is located in the North due to the relatively intact nature of its native vegetation, ranging from foothill forests to alpine woodlands. While fire is vital for maintaining the health and regeneration of our ecosystems, severe bushfires can have devastating impacts on biodiversity, with few refuges left for recovery of both plants and animals.

Fires in catchment areas have both immediate and long-term impacts on water supply in terms of quality, erosion, river health and yields. Air quality for the region and beyond is also an issue to be managed.

Climate change in the Shire may have a range of impacts e.g. on water resources, bushfire frequency and intensity, primary production and infrastructure. As well as the direct environmental impacts of climate change it will interact with other drivers of change such as population growth.

Need to further improve the community's understanding of the role of fire in the environment (DELWP FOPs) and increase shared responsibility for risk, prevention and preparedness for bushfire.

Management of fuel loads must be a priority, which increases the workload on fires services and municipalities.

Minimise water use in a bushfire, replacement of water from private dams.

Page **15** of **77**

³ Fires in the home - CFA

Part 4 - Fire Management Objectives

Plan Aim

For the MFMPC to collaboratively work together with the Baw Baw community, including organisations and business, to develop a plan that is risk based and enables a whole of landscape approach to fire management planning and to implement the plan in an integrated and coordinated approach to benefit the community and those that adjoin it.

Plan Objectives

Municipal Objectives Gippsland Regional Objectives Key Theme 1 Key Theme 1 Planning together Planning together The Baw Baw Municipal Fire Management Planning Gippsland Regional Strategic Fire Committee (MFMPC) will consist of appropriate Management Planning Committee (RSFMPC) will representatives from relevant fire agencies, local consist of appropriate representatives from government and other agencies as appropriate. government and other agencies as outlined in the The committee will meet at least quarterly. IFMP framework, will meet at least quarterly. The Baw Baw MFMPC will: To support the development of Municipal Fire Carry out a municipal risk assessment and Management Plans (MFMPs) for each Gippsland treatment analysis using an agreed consistent municipality the Gippsland RSFMPC will: process i.e. Victorian Fire Risk Register - Bushfire Carry out a risk assessment for the Gippsland (VFRR-B) region which identifies Regional and above risks Use municipal environmental scan data to inform and provide a list of risks and recommended the planning process. treatments to Gippsland Municipal Carry out a stakeholder analysis and develop a Management Planning Committees (MFMPCs) for communications plan which takes into account consideration in the development of their plans existing channels of communication and the needs Ensure each MFMPC has access to demographic, of stakeholder groups including communities. climate and population statistics and forecasts for their municipality to assist in the planning process Carry out a stakeholder analysis and develop a communications strategy which takes into account existing channels of communication and the needs of stakeholder groups and the broader community. Key Theme 2 Key Theme 2 Implementing collaboratively Implementing collaboratively

Member agencies of the Baw Baw MFMPC will actively support the municipal planning process through the provision of appropriate staff, expertise and data.

Member agencies of the Baw Baw MFMPC will contribute to the delivery of agreed works and treatments through inclusion in their agency business plans.

For bushfire the Baw Baw MFMPC will work with adjoining municipalities to ensure a seamless approach to fire management across boundaries.

Member agencies of the Gippsland RSFMPC will actively support the municipal planning process through the provision of appropriate staff, expertise and data.

Member agencies of the Gippsland RSFMPC will contribute to the delivery of agreed works and treatments through inclusion in their agency business plans.

For bushfire the RSFMPC will evaluate and monitor planning arrangements across municipal boundaries and will provide expert advice and

Municipal Objectives	Gippsland Regional Objectives
	assistance to ensure a seamless approach to fire
	planning across the region.
	The RSFMPC will work with adjoining regions and the
	NSW fire services to ensure a seamless approach
	to bushfire management across boundaries.
Key Theme 3	Key Theme 3
Building knowledge	Building knowledge
The Baw Baw MFMPC will review municipal risks and	The RSFMPC will review regional risks annually and
treatments annually and provide any	provide any amendments to relevant MFMPCs for
amendments to the MEMPC and the Gippsland	consideration.
RSFMPC.	The Regional Strategic Fire Management Plan
The Baw Baw MFMP will be reviewed for currency	(RSFMP) will be reviewed for currency annually,
annually, after a major incident or as directed	after a major incident or after significant changes
under legislation.	to the environment, agency composition or
	responsibilities, or regional infrastructure
Key Theme 4	Key Theme 4
Building capacity	Building capacity
The Baw Baw MFMPC will actively seek opportunities	The RSFMPC will actively seek opportunities for
for stakeholder collaboration to improve outcomes	agency collaboration to improve outcomes for
for communities and to reduce duplication and	communities and to reduce duplication and
agency workloads.	agency workloads
Key Theme 5	Key Theme 5
Using fire	Using fire
The Baw Baw MFMPC will actively encourage the	The RSFMPC will actively encourage the use of
use of planned fire to achieve positive ecological	planned fire to achieve positive ecological and
and community safety outcomes.	community safety outcomes
The Baw Baw MFMPC will work with fire agencies in	The RSMPC will work with fire agencies in the
the development of processes aimed at improving	development of policies and strategies aimed at
fire management on private land for community	improving fire management on private land for
safety, as well as ecological purposes.	ecological as well as community safety purposes,

Plan Outcomes

• This Plan will assist in the coordination of fire mitigation works and treatments across all land tenures, the community and all agencies.

and to achieve integration of complementary

works on Private and Public land.

- Identify and review existing fuel management breaks, control lines and fire access road networks and then map to aid in the mitigation of bushfire.
- Enable agencies to identify the need for, and target structure fire mitigation works/treatments.
- Identify locations with the potential for chemical involved fire to enable the assessment of risk and treatment effectiveness.
- Providing informed advice to the MEMPC and the RSFMPC with respect to fire management.
- The MFMP is used to inform agency planning across the relevant components of Prevention, Preparedness, Response and Recovery (PPRR).

Links to Other Plans

Primarily the 'links to other plans' table represents other agency/organisation plans relating to the PPRR spectrum.

Links to Organisations

Country Fire Authority: www.cfa.vic.gov.au

Department of Health and Human Services: www.dhhs.vic.gov.au

Department, Environment, Land, Water and Planning: www.delwp.vic.gov.au

Emergency Services Commissioner Victoria: www.emv.vic.gov.au

HVP Plantations: <u>www.hvp.com.au</u>

Municipal Association Victoria: www.mav.asn.au

Parks Victoria: www.parkweb.vic.gov.au

Baw Baw Shire Council: www.bawbawshire.vic.gov.au

VicRoads: www.vicroads.vic.gov.au



Tarago Reservoir

Part 5 - Fire Management Risk Strategies

The underlying guiding principle that drives fire management objectives at all levels is protection and preservation of life, property and the environment.

There are a range of standard fire management strategies and treatments that are applied across the state, region or municipality, and as such will not be listed against each identified asset in the Register of Assets at Risk or in the Multi Agency Works-plan. These standard fire management strategies and treatments are listed in the following sections below.

In addition, the Register of Assets at Risk has been separated into the three fire risk elements. Bushfire (or grassland fire), Structure and Chemical:

- Attachment A-1 Register of Assets at Risk Bushfire
- Attachment A-2 Register of Assets at Risk Structure Fire
- Attachment A-3 Register of Assets at Risk Fire Involving Chemicals

Bushfire Treatments

A range of bushfire mitigation strategies and treatments exist that are applied consistently across the State and Municipality, these include;

- provisions in the Victorian Planning Scheme;
- Bushfire Management Overlays/Bushfire Prone Areas;
- provisions in the Building Code of Australia (BCA);
- compliance and enforcement of legislation;
- declared Fire Danger Period/prohibited period⁴ and restrictions;
- Total Fire Ban day declarations;
- community information and warnings;
- powerline hazard tree identification, management and reporting;
- Fire Hazard Inspection Program and issuing of Fire Prevention Notices;
- public awareness programs multimedia communications;
- Roadside vegetation management by VicRoads, DELWP and municipal councils;
- Council patrols and inspections;
- emergency management signage;
- event management plans;
- · routine asset maintenance; and
- Bushfire Attack Level (BAL) assessments for new buildings proposals.

Where the MFMPC has identified assets at risk from bushfire that require additional, specific treatments, these are listed in Attachment A-1 Register of Assets at Risk - Bushfire. This attachment identifies initial risk ratings using the Victorian Fire Risk Register - Bushfire (VFRR-B) data, with current treatments, then taken into account to establish a level of residual risk.

Individuals also need to understand their personal level of bushfire risk and undertake their own mitigation measures, including to prepare and plan for bushfire and act upon their plans when required.

Recommendations from the Victorian Bushfire Royal Commission (VBRC) into the 2009 Fires have re-focused on a number of existing strategies with enhanced activities such as;

- identifying hazard trees in relation to powerlines, refer Attachment C-1;
- Community Information Guides (CIG), refer Attachment C-2;
- Neighbourhood Safer Place Place of Last Resort (NSP-PLR), refer Attachment C-3;
- Fire Refuges none located in Baw Baw, refer Attachment C-4;
- increase of prescribed burning of public land; refer Multi Agency Works plan, Attachment
 B; and
- implement a systematic State-wide program of bushfire risk assessment for all roads and provision to ensure conformity with the obligations in Section 43⁵ of the CFA Act and with the objectives expressed in the VicRoads 1985 Code of Practice.

⁴ Forests Act 1958 - SECT 65 Enforcement of burning off etc. near State forest or national park

⁵ Country Fire Authority Act 1958 - SECT 43



Structure Fire Risk Treatments

Structural risk in the Baw Baw municipality consists of a mix of residential, commercial and industrial premises, with the largest concentrations in the large towns of Warragul and Drouin. Smaller towns such as Trafalgar, Yarragon, Longwarry and Neerim South contain mainly residential and commercial properties.

A considerable number of residential properties exist in remote locations throughout the municipality.

A range of strategies and treatments exist which are applied consistently across the state and municipality to reduce the occurrence and impact of structure fires. These include;

- provisions in the Victorian Building Act;
- provisions the Victorian Planning Scheme;
- compliance and enforcement of legislation;
- Council Essential Safety Measures Procedures and audit inspections;
- industry guidelines;
- Standards (i.e. electrical safety);
- engineered controls;
- · fire service response planning and training;
- staff training;
- event permits and event management plans;
- targeted education programs; and
- public awareness programs multimedia communications.

Where the MFMPC has identified assets at risk from structure fire that require additional, specific treatments, these are listed in Attachment A-2 Register of Assets at Risk – Structure Fire.



Photo courtesy of VicPol

Essential Safety Measures Procedures and Building Inspections

Baw Baw Shire Council is responsible under Section 212 of the *Building Act 1993*⁶ for the administration and enforcement of Parts 3, 4, 5, 7 and 8 of the Act and the *Building Regulations 2006* in its municipal district. This includes the Building Commission's Essential Safety Measures Maintenance Manual.

Council's role and obligations in ensuring essential safety measures are in place and operable is twofold:

- Council as a compliance authority
- The Building Act 1993 and the Building Regulations 2006 require Council to audit relevant buildings and to ensure appropriate essential safety measures are in place and being maintained.
- Council as an asset owner and manager
- Council has the responsibility as a building and asset manager to ensure buildings they manage have appropriate safety measures in place.

Fires Involving Chemicals Risk Treatments

A range of strategies and treatments exist that are applied consistently across the state and municipality for the storage and transport of chemicals which may be involved in a fire. These include:

- site specific plans;
- Australian Code for the Transport of Dangerous Goods by Road and Rail;
- Emergency Procedure Guides Transport (AS 1678 series);
- Material Safety Data Sheets (MSDS);
- compliance and enforcement of legislation;
- industry guidelines;
- engineered controls;
- fire service response planning and training;
- staff training; and
- inspections.

6

⁶ Building Act 1993

Where the MFMPC has identified assets at risk from fires involving chemicals that require additional, specific treatments, these are listed in Attachment A-3 Register of Assets at Risk – Fires Involving Chemicals.



Parks Victoria constructed new walking track at Labertouche Bushland Reserve after the 2009 fires

Part 6 - Improvement, Plan Reporting and Review Process

Baw Baw Shire Council has a legislative responsibility under the EM Act to develop a MEMP, and under the CFA Act to develop and implement, as a sub plan of the MEMP, a Municipal Fire Management Plan (MFMP).

Audit Plan

For councils wholly or partly within the Country Area of Victoria, the MFMP will be audited in accordance with the requirements of the CFA Act 1958.

Plan Review and Update

The plan will be reviewed and updated annually by the MFMPC. This review will take into account works completed, environmental changes and any additional risks. Significant changes must be approved by the committee and articulated through the MEMPC to Council for adoption.

The plan may also be reviewed;

- following significant incidents if required;
- as directed by the State or Regional Fire Management Planning Committees; or
- as required by legislation.

The MFMPC will report quarterly to the MEMPC and the RSFMP.

Attachment A-1 Register of Assets at Risk - Bushfire

The Fire Danger Index (FDI) rating system takes account of four factors: temperature, relative humidity, wind speed and 'drought factor'. Traditionally the FDI has used a scale up to 150 for Grassland Fire and 100 for Forest fire, see charts below:

Fire Danger Rating	Forest FDI	Grassland FDI			
Code Red	100 +	150 +			
Extreme	75 – 99	100 -149			
Severe	50 – 74	50 - 99 25 - 49			
Very high	25 - 49				
High	12 – 24	12 – 24			
Low to Moderate	0 - 11	0 - 11			

VFRR-B Asset ID	Asset Type	Description	- -	Likely Scenario based on the McArthur Forest Fire Danger Indices (FFDI) rating of 100	Raw Risk Rating	Existing Treatments	Likelihood	Consequence	Residual Risk	Treatment Recommendations	Treatment	Detail/Comments
TBA	Cultural	Walhalla Goldfield Rail Line	Bushfire		Extreme	Same as for Economic						Committee of Management
ТВА	Economic	Mount Baw Baw Alpine Resort				212 Routine Asset Site maintenance, Other 223 Roadside Veg Mngt, VicRoads. Main Neerim Road. 231 Burn Program, DELWP 409 EM Plan (site), Other				Review EM Plan		DELWP land manger
ТВА	Human Settlement - SFP	Mount Baw Baw Alpine Resort				212 Routine Asset Site maintenance, Other 223 Roadside veg mngt, VicRoads. Main Neerim Rd from Drouin to Mount Baw Baw Tourist Rd. 223 Roadside Veg Mngt, VicRoads. Mount Baw Baw Tourist Rd from Main Neerim Rd to Noojee. 231 Burn Program, DELWP 409 EM Plan (site), Other						Land Manager - DELWP
6001	Human Settlement - SFP	Tanjil South PS	Rushtire	Fire impacting from external grasslands	High	212 Routine asset site maintenance, DEECD 407 EM Plan (site), DEECD	Unlikely	Major	Medium			
6021	Human Settlement - Residential	Drouin	Bushfire	Fire impacting town from external grasslands	Low	107 FRV, CFA 209 Routine maintenance of rail line, Utility 205 Fuel hazard mngt, Other 223 Roadside veg mngt, VicRoads. Princes Hwy, full width cut Fence line to fence line. 404 FP & hyd installation & maintenance, LGA		erate	Mo			
6022	Human Settlement - Residential	Drouin Interface	Bushfire	Fire impacting from external grasslands	High	107 FRV, CFA 205 Fuel hazard mngt, Other 209 Routine maintenance of rail line, Utility 404 FP & hyd installation & maintenance, LGA		(I)	Medium			Robin Hood Estate access & egress issues.

<u>www.bawbawshire.vic.gov.au</u>
Page **24** of **77**

VFRR-B Asset ID	Asset Type	Description	Risk Category	Likely Scenario based on the McArthu Forest Fire Danger Indices (FFDI) rating of 100	Raw Risk Rating	Existing Treatments	Likelihood	Consequence	Residual Risk	Treatment Recommendations	Treatment Priority	Detail/Comments
6030	Human Settlemen - SFP	t Labertouche PS	Bushfire	Fire impacting from external grasslands	High	100 Community education/engagement, CFA 212 Routine Asset Site maintenance, Other 407 EM Plan (site), DEECD	Unlikely	Major	Medium	O Z		
6031	Human Settlemen - SFP	t Drouin West PS	Bushfire	Fire impacting from external grasslands	High	100 Community education/engagement, CFA 212 Routine Asset Site maintenance, Other 407 EM Plan (site), DEECD	<u>></u>		اعا			
6033	Human Settlemen - SFP	t Drouin SC	Bushfire	Fire impacting from external grasslands	Low	100 Community education/engagement, CFA 212 Routine Asset Site maintenance, Other 407 EM Plan (site), DEECD	Unlikely	te		O Z		Buffeted by Town
6034	Human Settlemen - SFP	t Chairo Christian School - Drouin East Campus	Bushfire	Fire impacting from external grasslands	High	212 Routine Asset Site maintenance, Other 407 EM Plan (site), DEECD	Unlikely	Major	Medium	O Z		
6035	Human Settlemen - SFP	t Chairo Christian School - Drouin Main Campus	Bushfire	Fire impacting from external grasslands	High	212 Routine Asset Site maintenance, Other 407 EM Plan (site), DEECD	Unlikely		١٤			
6038	Human Settlemen - SFP	t Drouin South PS	Bushfire	Fire impacting from external grasslands	High	100 Community education/engagement, CFA 212 Routine Asset Site maintenance, Other 407 EM Plan (site), DEECD	Unlikely		틸	I		
6039	Human Settlemen - SFP	t Ripplebrook PS	Bushfire	Fire impacting from external grasslands	High	212 Routine Asset Site maintenance, Other 407 EM Plan (site), DEECD	Unlikely		Medium			
6040	Human Settlemen - SFP	t Athlone PS	Bushfire	Fire impacting from external grasslands	High	212 Routine Asset Site maintenance, Other 407 EM Plan (site), DEECD 405 Emergency water supply, LGA	<u>></u>		<u>ا ڇ</u>			Static water supply located at Athlone Hall
6041	Human Settlemen - SFP	t Drouin SC - Blackwood Annexe	RUSHTIFE	Fire impacting from external grass & woodlands	High	212 Routine Asset Site maintenance, Other 407 EM Plan (site), DEECD	_		Medium			
6042	Human Settlemen - SFP	t Lardner and District PS	Rushtire	Fire impacting from external grasslands	High	212 Routine Asset Site maintenance, Other 407 EM Plan (site), DEECD	Unlikely	Major	Medium	O _Z		
6044	Human Settlemen - SFP	t Bona Vista PS	Rushtire	Fire impacting from external grasslands	High	100 Community education/engagement, CFA 212 Routine Asset Site maintenance, Other 407 EM Plan (site), DEECD	_		Medium			
6047	Human Settlemen - Residential	t Noojee	BUShtire	Fire impacting town from external grasslands	Extreme	107 FRV, CFA 100 Community education/engagement, CFA 113 Tourism Fire Awareness Program, LGA 223 Roadside veg mngt, VicRoads. Main Neerim Rd from Drouin to Mount Baw Baw Tourist Rd. 231 Burn Program, DELWP 404 FP & hyd installation & maintenance, LGA 405 Emergency water supply, CFA 416 Fire Access Rd & Trk, DELWP 420 CIG, CFA		hic		Personal evacuation plans Community evacuation exercise Community Siren	1	High vulnerability. Potential life loss evacuation planning needed

<u>www.bawbawshire.vic.gov.au</u>
Page **25** of **77**

VFRR-B Asset ID	Asset Type	Description	ateg	Likely Scenario based on the McArthur Forest Fire Danger Indices (FFDI) rating of 100	Raw Risk Rating	Existing Treatments	Likelihood	Conseduence	Residual Risk		Treatment Recommendations	Treatment	Detail/Comments
	Human Settlement - Other	Tanjil Bren	Bushfire	Fire impacting town from external wet & damp forest	Extreme	106 CFG, CFA 107 FRV, CFA 113 Tourism Fire Awareness Program, LGA 231 Burn Program, DELWP 404 FP & hyd installation & maintenance, LGA 405 Emergency water supply, Govt agencies 416 Fire Access Rd & Trk, DELWP 420 CIG, CFA	Possible				Personal evacuation plans	3	Remote, high vulnerability.
6049	Human Settlemeni - Residential	Erica and Rawson	Bushfire	Fire impacting town from external dry & damp forest	Extreme	106 CFG, CFA 107 FRV, CFA 109 Annual door knock with fire safety package, CFA local brigade. 113 Tourism Fire Awareness Program, LGA 231 Burn Program, DELWP 404 FP & hyd installation & maintenance, LGA 405 Emergency water supply, Govt agencies 416 Fire Access Rd & Trk, DELWP 420 CIG, CFA	Likely	erate			Personal evacuation plans	3	
8054	Human Settlement	Caringal Scout Camp, Telbit Rd, Tyres Junction	Busnille	Fire impacting town from external dry forest	Extreme	212 Routine Asset Site maintenance, Other	Likely	rate			407 EM Plan (site)	1	Unaware of plan
055	Human Settlement - Residential	Walhalla	Busntire	Fire impacting town from external dry forest	Extreme	106 CFG, CFA 107 FRV, CFA 109 Annual door knock with fire safety package, CFA local brigade. 113 Tourism Fire Awareness Program, LGA 231 Burn Program, DELWP 209 Routine maintenance of rail line, Utility 405 Emergency water supply, LGA 416 Fire Access Rd & Trk, DELWP	Possible		High		Personal evacuation plans	2	High vulnerability. Inadequate water. Economic loss/regional tourism strategies.
058	Human Settlement - Other	Neerim Junction and Nayook	Rushtire	Fire impacting town from external grasslands	Medium	106 CFG, CFA 107 FRV, CFA 113 Tourism Fire Awareness Program, LGA 202 Burn Program, CFA/DELWP/LGA 223 Roadside veg mngt, VicRoads. Main Neerim Rd from Drouin to Mount Baw Baw Tourist Rd. 405 Emergency water supply, Govt Agencies	Possible		Medium				Low vulnerability
059	Human Settlement - SFP	Rubicon Outdoor Centre – Nayook Camp, 610 Nayook- Powelltown Rd Glen Waverley High School Camping Ground, 530 Nayook-Powelltown Rd, Nayook	Bushtire	Fire impacting from external dry forest.		113 Tourism Fire Awareness Program, LGA 231 Burn Program, DELWP 212 Routine Asset Site maintenance, Other 405 Emergency water supply, 407 EM Plan (site)	Possible	Ф			217 FMZ, DELWP	4	
060	Human Settlement - SFP	Forest Edge Camp, McKenzie's Rd, Neerim East	Bushfire	Fire impacting from external dry forest in the south.	Liah	212 Routine Asset Site maintenance, Other 404 FP & hyd installation & maintenance, LGA 409 EM Plan (site), Other 407 EM Plan (site), DEECD	Possible		un Car	O _N			Youth camp

<u>www.bawbawshire.vic.gov.au</u>
Page **26** of **77**

VFRR-B Asset ID	Asset Type	Description	rteg	Likely Scenario based on the McArthui Forest Fire Danger Indices (FFDI) rating of 100	Raw Risk Rating	Existing Treatments	Likelihood	Consequence	Residual Risk	Treatment Recommendations	Treatment	Detail/Comments
6061	Human Settlement - Residential	Neerim South	Rushtire	Fire impacting town from external grasslands	Medium	106 CFG, CFA 107 FRV, CFA 113 Tourism Fire Awareness Program, LGA 223 Roadside veg mngt, VicRoads. Main Neerim Rd from Drouin to Mount Baw Baw Tourist Rd. 231 Burn Program, DELWP 404 FP & hyd installation & maintenance, LGA	Possible	Moderate	Medium			Low vulnerability
6064	Human Settlement - SFP	Neerim South Caravan Park	Ruchtira	Fire from internal source & potential impact from grass fire.	Very High	212 Routine Asset Site maintenance, Other 303 Patrol/Inspection, LGA 409 EM Plan (site), Other	Unlikely	Moderate	Low			
6065	Human Settlemen - Other	Jindivick	BUShiire	Fire impacting town from external vegetation.	Medium	107 FRV, CFA 405 Emergency water supply, CFA	Possible	Moderate	Medium			Low vulnerability
6066	Human Settlemeni - Other	Glen Cromie Caravan Park, Drouin West	Bushfire	Fire impacting from external dry forest.	Very High	212 Routine Asset Site maintenance, Other 303 Patrol/Inspection, LGA 409 EM Plan (site), Other	Possible	Moderate	Medium			Burnt out dry sclerophyll forest in Feb 2009.
6067	Human Settlement - SFP	Brighton Grammar School Camping Ground, Bunyip State Park	Bushfire	Fire impacting from external dry forest.	Very High	Revaluate in 2013						Burnt out in Feb 2009. Location – Forest Rd, Labertouche Nth.
6068	Human Settlement - SFP	Settlers Rest Caravan Park, Longwarry North	RUShtire	Fire impacting from external grasslands.	, ,	212 Routine Asset Site maintenance, Other 303 Patrol/Inspection, LGA 409 EM Plan (site), Other	Possible	Moderate	Medium			EM Plan confirmed
6069	Human Settlemeni - Residential	Longwarry	RHENTIFA	Fire impacting town from external grasslands & scrub in low lying areas.	Medium	107 FRV, CFA 109 Public awareness, CFA 202 Burn Program, CFA/DELWP/LGA 209 Routine maintenance of rail line, Utility 223 Roadside veg mngt, VicRoads. Princes Hwy, full width cut Fence line to fence line. 404 FP & hyd installation & maintenance, LGA	Unlikely	Ф	Low			Old farming properties with new residential areas.
6077	Human Settlement - SFP	Lardner Park Farm World vacant	Bushtire	Fire impacting from external grasslands.	High	212 Routine Asset Site maintenance, Other 409 EM Plan (site), Other	Unlikely	1	NO			
6077	Human Settlement - SFP	Lardner Park Farm World with event	Bushfire	Fire starts within Park area	High	212 Routine Asset Site maintenance, Other 409 EM Plan (site), Other (event mngt)	Unlikely	1	MO C			Various events held during FDP.
6078	Human Settlement - SFP	Ellinbank Research Station DELWP	Bushfire	Fire impacting from external grasslands.	High	212 Routine asset site maintenance DELWP 409 EM Plan (site), DELWP 432 EM Plan, LGA	Unlikely	Minor	NO Y			
6093	Human Settlement - Residential	Buln Buln	Bushtire	Fire impacting town from external grasslands.	Medium	107 FRV, CFA 203 Crown land fuel reduction, DELWP 404 FP & hyd installation & maintenance, LGA	Unlikely	Moderate	Low			Low vulnerability

<u>www.bawbawshire.vic.gov.au</u>

VFRR-B Asset ID	Asset Type	Description	atteg	Likely Scenario based on the McArthu Forest Fire Danger Indices (FFDI) rating of 100	Raw Risk Rating	Existing Treatments	Likelihood	Consequence	Residual Risk	Treatment Recommendations	Treatment Priority	Detail/Comments
6094	Human Settlemer - Residential	t Warragul North Interface	Rushtire	Fire impacting town from external grasslands.	Low	107 FRV, CFA 205 Fuel hazard mngt, Other 209 Routine maintenance of rail line, Utility 223 Roadside veg mngt, VicRoads. Princes Hwy, full width cut Fence line to fence line. 404 FP & hyd installation & maintenance, LGA	Unlikely	Moderate	Low	O _Z		Polygon includes new estates in the west.
6095	Human Settlemer - Residential	^t Warragul South	Rushtire	Fire impacting town from external grasslands.	Medium	107 FRV, CFA 202 Burn Program, CFA/DELWP/LGA 205 Fuel hazard mngt, Other 209 Routine maintenance of rail line, Utility 223 Roadside veg mngt, VicRoads. Princes Hwy, full width cut Fence line to fence line. 404 FP & hyd installation & maintenance, LGA	Unlikely	Φ.		Q		Low vulnerability
6096	Human Settlemer - Residential	^{it} Darnum	Rushtire	Fire impacting town from external grasslands.	Medium	106 CFG, CFA 107 FRV, CFA 110 Public Awareness, LGA 209 Routine maintenance of rail line, Utility 223 Roadside veg mngt, VicRoads. Princes Hwy, full width cut Fence line to fence line. 404 FP & hyd installation & maintenance, LGA	Unlikely	e e		O _N		
6097	Human Settlemer - Residential	t Yarragon	RUSHTIFE	Fire impacting town from external grasslands.	Medium	106 CFG, CFA 107 FRV, CFA 110 Public Awareness, LGA 209 Routine maintenance of rail line, Utility 223 Roadside veg mngt, VicRoads. Princes Hwy, full width cut Fence line to fence line. 404 FP & hyd installation & maintenance, LGA	Unlikely	e e		O _Z		Low vulnerability
6098	Human Settlemer - Residential	t Nilma	Rushtire	Fire impacting town from external grasslands.	Medium	107 FRV, CFA 106 CFG, CFA 209 Routine maintenance of rail line, Utility 223 Roadside veg mngt, VicRoads. Princes Hwy, full width cut Fence line to fence line. 404 FP & hyd installation & maintenance, LGA	Unlikely	Φ		O _Z		
6099	Human Settlemer - Residential	t Trafalgar	BUSDTIFE	Fire impacting town from external grasslands.	Medium	106 CFG, CFA 107 FRV, CFA 110 Public Awareness, LGA 209 Routine maintenance of rail line, Utility 223 Roadside veg mngt, VicRoads. Princes Hwy, full width cut Fence line to fence line. 404 FP & hyd installation & maintenance, LGA	Unlikely	Moderate	Low			Low vulnerability
6100	Human Settlemer - Other	Narracan	Rushtire	Fire impacting town from external grasslands.	High	106 CFG, CFA 107 FRV, CFA	Unlikely	(a)	Low	O Z		Low vulnerability
6101	Human Settlemer - Other	t Coalville	Rushtire	Fire impacting town from external grasslands.	High	231 Burn Program, DELWP 223 Roadside veg mngt, VicRoads. Princes Hwy, full width cut Fence line to fence line.	Possible	l m	Medium	O Z		

<u>www.bawbawshire.vic.gov.au</u>
Page 28 of 77

VFRR-B Asset ID	Asset Type	Description	lteg	Likely Scenario based on the McArthui Forest Fire Danger Indices (FFDI) rating of 100	Rating	Existing Treatments	Likelihood				Treatment Recommendations	Treatment Priority	Detail/Comments
6102	Human Settlemen - Residential	t Thorpdale	RUShtire	Fire impacting town from external grasslands & scrub along river.	Medium	107 FRV, CFA 404 FP & hyd installation & maintenance, LGA	Unlikely	Moderate	Low	ON O			Low vulnerability
6103	Human Settlemen - Residential	t Willow Grove	Bushfire	Fire impacting town from external grasslands.	High	107 FRV, CFA 110 Public awareness, LGA 202 Burn Program, CFA/DELWP/LGA 231 Burn Program, DELWP 223 Roadside veg mngt, VicRoads. Willowgrove Rd from Willow Grove to Trafalgar. 404 FP & hyd installation & maintenance, LGA	ele	0		ON			Blue Rock Dam buffer zone not managed.
6104	Human Settlemen - Other	t Westbury	BUShtire	Fire impacting town from external grasslands.	Medium	106 CFG, CFA 107 FRV, CFA 110 Public awareness, LGA 231 Burn Program, DELWP 405 Emergency water supply, Govt Agencies	Possible	Φ		ON			CFG Current. Low vulnerability.
6105	Human Settlemen - Other	t Aberfeldy	Bushtire	Fire impacting town from external dry forest.	Extreme	106 CFG, CFA 109 Public awareness, CFA 231 Burn Program, DELWP 405 Emergency water supply, Govt Agencies 416 Fire Access Rd & Trk, DELWP	Likely	rate		Yes	Personal evacuation plans	1	Isolated/scattered Community, high vulnerability. Direct fire impact Jan 2013. Significant losses, one fatality.
6108	Human Settlemen - SFP	t Thomson Work Centre	Bushfire		Extreme	409 EM Plan, Melbourne Water	Possible	Minor	Low	ON ON			Approx. 10 employees.
6109	- SFP	t Tarago Reservoir Treatment Plant	Bushfire		High	214 Routine asset site maintenance, Utility							Approx. 10 people at WTP
6110	Human Settlemen - SFP	t Tarago Work Centre	Bushfire		Very High	n 214 Routine asset site maintenance, Utility							
6111	Human Settlemen - Other	t Moondarra	Bushfire	Fire impacting town from external dry forest and ember attack.	Extreme	109 Annual door knock with fire safety package, CFA local brigade. 231 Burn Program, DELWP 416 Fire Access Rd & Trk, DELWP	Possible			9			High vulnerability
6112	Human Settlemen - SFP	t Rawson PS & Rawson After School Care	Rushtire	Same as for Erica & Rawson Townships	High	213 Routine asset site maint. School 407 EM Plan (site), DEECD	Likely	Moderate	High	ON ON			
6114	Human Settlemen - SFP	t Noojee PS	Bushfire	Same as Noojee Township	High	213 Routine asset site maint. School 407 EM Plan (site), DEECD	Possible	Catastrophic	Very High	ON			
6115	Human Settlemen - SFP	t Neerim District SC	Bushfire	Same as Neerim South	High	213 Routine asset site maint. School 407 EM Plan (site), DEECD	Possible	Φ		ON ON			
6116	Human Settlemen - SFP	t Neerim South PS	Bushfire	Same as Neerim South	High	213 Routine asset site maint. School 407 EM Plan (site), DEECD	Possible	(D)		9			

<u>www.bawbawshire.vic.gov.au</u>
Page 29 of 77

VFRR-B Asset ID	Asset Type	Description	rteg	Likely Scenario based on the McArthur Forest Fire Danger Indices (FFDI) rating of 100	1	Existing Treatments	Likelihood		Residual Risk	Treatment Recommendations	Treatments Detail/Comments
6117	Human Settlement - SFP	Jindivick PS	Bushfire	Same as Jindivick Township	High	213 Routine asset site maint. School 407 EM Plan (site), DEECD	Possible	Moderate	Medium		
6118	Human Settlement - SFP	Longwarry PS	Bushfire	Same as Longwarry Township	High	213 Routine asset site maint. School 407 EM Plan (site), DEECD	Possible	erate	M CZ		
6119	Human Settlement - SFP	Drouin PS	Bushfire	Same as Drouin Township	Low	213 Routine asset site maint. School 407 EM Plan (site), DEECD	Unlikely	erate	M CZ		
6120	Human Settlement - SFP	St Ita's Catholic PS, Drouin	Bushfire	Same as Drouin Township	Low	213 Routine asset site maint. School 407 EM Plan (site), DEECD	Unlikely	erate	MO S		
6121	Human Settlement - SFP	Nilma PS	Bushfire	Same as Nilma Township	High	213 Routine asset site maint. School 407 EM Plan (site), DEECD		erate	A C	2	
6122	Human Settlement - SFP	The Summit Adventure Camp Trafalgar East	Bushfire	Fire impacting town from external dry forest, grassland & plantation.	Very High	212 Routine Asset Site maintenance, Other 409 EM Plan (site), Other	Unlikely	erate	MO Z		The Summit Park, Trafalgar East, SVSE Map 6828 Grid Ref K4
6123	Human Settlement - Other	Trafalgar East	RUSHTIFA	Fire impacting settlement from external dry forest.	High	223 Roadside veg mngt, VicRoads. Princes Hwy, full width cut Fence line to fence line. 303 Patrol/Inspection, LGA	<u>e</u>	_	MO 2		Low vulnerability. Small holdings, grazed
6124	Human Settlement - Other	Crossover		Fire impacting settlement from external grassland & dry woodland.	Extreme	231 Burn Program, DELWP	ale		MO CE		VFRR-B to review Raw Risk Rating, separation distance figure possibly incorrect giving a too high rating. Small farming community
6125	Human Settlement - Other	Neerim	Rughtire	Fire impacting settlement from external grassland.	High	106 CFG, CFA 223 Roadside veg mngt, VicRoads. Main Neerim Rd from Drouin to Mount Baw Baw Tourist Rd. 231 Burn Program, DELWP	Possible	Minor	MO		Small farming community 2 x CFG Current
6126	Human Settlement - Other	Hill End	RUSHTIFA	Fire impacting settlement from external grassy woodlands.	Very High	106 CFG, CFA 231 Burn Program, DELWP 405 Emergency water supply, Govt agencies	90	_	MOJ CZ		VFRR-B to review Raw Risk Rating, vulnerability rating possibly incorrect giving a too high rating. Dairy farming –grazed with pockets of bush. No reticulated water.
6127	Human Settlement - Other	Robin Hood	Rushtire	Fire impacting from external grasslands	Medium	303 Patrol/inspection, LGA	Possible	_	A C Z		
6128	Human Settlement - Other	Rokeby	Rushtire	Fire impacting town from external grassy woodlands	Medium	303 Patrol/inspection, LGA	Possible	_	M Z		CFG Current
6129	Human Settlement - SFP	Darnum PS	Bushfire	Same as Darnum Township	High	213 Routine Asset Site Maint. School 407 EM Plan (site), DEECD	Unlikely	Moderate	M 2		

<u>www.bawbawshire.vic.gov.au</u>
Page 30 of 77

VFRR-B Asset ID	Asset Type	Description	ateg	Likely Scenario based on the McArthur Forest Fire Danger Indices (FFDI) rating of 100	Raw Risk Rating	Existing Treatments	Likelihood		residudi Risk Other	Treatment Recommendations	Treatment Priority	Detail/Comments
6130	Human Settlement - SFP	St Joseph's PS, Warragul	Bushfire	Same as Warragul South	High	213 Routine asset site maint. School 407 EM Plan (site), DEECD	Unlikely	Moderate	A C			
6131	Human Settlement - SFP	Marist Sion SC, Warragul	Bushfire	Same as Warragul South	High	213 Routine asset site maint. School 407 EM Plan (site), DEECD	Unlikely	Moderate	A CZ			
6132	Human Settlement - SFP	Warragul Regional College	Bushfire	Same as Warragul South	High	213 Routine asset site maint. School 407 EM Plan (site), DEECD	Unlikely	erate	A CZ			
6133	Human Settlement - SFP	Education Centre Gippsland Community College, Warragu	Bushfire	Same as Warragul South	High	213 Routine asset site maint. School 407 EM Plan (site), DEECD	Unlikely	Moderate	A CZ			
6134	Human Settlement - SFP	Central Gippsland TAFE, Warragul	Bushfire	Same as Warragul South	High	213 Routine asset site maint. School 407 EM Plan (site), DEECD		erate	A CZ			
6135	- SFP	School	Bushfire	Not at threat of bushfire	Low	213 Routine asset site maint. School 407 EM Plan (site), DEECD			<u> </u>			
6136	Human Settlement	Warragul PS	Bushfire	Not at threat of bushfire	Low	213 Routine asset site maint. School 407 EM Plan (site), DEECD						
6137		St Pauls Grammar, Sutton St, Warragul	Bushfire	Not at threat of bushfire	Low	213 Routine asset site maint. School 407 EM Plan (site), DEECD			3 Q			
6138		St Pauls Grammar Rowen St	Bushfire	Not at threat of bushfire	High	213 Routine asset site maint. School 407 EM Plan (site), DEECD			8 Q			Reassess VFRR-B rating i.e. should be Low. Site is a LGA Relief Centre.
6139	Human Settlement		Bushfire	Not at threat of bushfire	Low	213 Routine asset site maint. School 407 EM Plan (site), DEECD		-	A CZ			
6141	Human Settlement	Thorpdale PS	Bushfire	Same as Thorpdale Township	High	100 Community education/engagement, CFA 213 Routine asset site maint. School 407 EM Plan (site), DEECD	Unlikely	erate	A CZ			
6142	Human Settlement - SFP		Bushfire	Same as Narracan Township	Very High	100 Community education/engagement, CFA 213 Routine asset site maint. School 407 EM Plan (site) DEECD	Unlikely	erate				
6143	Human Settlement - SFP		Bushfire	Not at threat of bushfire	Low	213 Routine asset site maint. School 407 EM Plan (site), DEECD			<u> </u>			
6144	Human Settlement	Trafalgar SC	Bushfire	Not at threat of bushfire	Low	213 Routine asset site maint. School 407 EM Plan (site), DEECD			<u> </u>			
6145	Human Settlement - SFP	St Josephs, Trafalgar	Bushfire	Same as Trafalgar Interface	High	213 Routine asset site maint. School 407 EM Plan (site), DEECD	Unlikely	erate	A CZ			
6146	Human Settlement - SFP	Yarragon PS	Bushfire	Same as Yarragon Township	High	213 Routine asset site maint. School 407 EM Plan (site), DEECD	Unlikely		A CZ			
6147	Human Settlement - SFP	: Willow Grove PS	Bushfire	Same as Willow Grove Township	Very High	213 Routine asset site maint. School 407 EM Plan (site), DEECD	Possible	Moderate	Medium CN			

<u>www.bawbawshire.vic.gov.au</u>

VFRR-B Asset ID	Asset Type	Description	Risk Category	Likely Scenario based on the McArthu Forest Fire Danger Indices (FFDI) rating of 100	Raw Risk Rating	Existing Treatments	Likelihood	Consequence	Residual Risk	Treatment Recommendations	Treatment	Detail/Comments
6148	Human Settlemen - SFP	t Bowen Park Kindergarten, Warragul	Bushfire	Same as Warragul North Interface	High	213 Routine asset site maint. School 407 EM Plan (site), DEECD	Unlikely	Moderate	Low	O _Z		
6149	Human Settlemen - SFP	t Yarragon Pre-school	Bushfire	Same as Yarragon Township	High	213 Routine asset site maint. School 407 EM Plan (site), DEECD	Unlikely	ம	Low	O _Z		
6150	Human Settlemen - SFP	t Willow Grove Kindergarten	Bushfire	Same as Willow Grove Township	High	213 Routine asset site maint. School 407 EM Plan (site), DEECD	Possible	Moderate	Medium	02		
6151	Human Settlemen - SFP	t Warragul Community Pre- school	Bushfire	Not at risk of bushfire	Low	213 Routine asset site maint. School 407 EM Plan (site), DEECD				92		
6152	Human Settlemen - SFP		Bushfire	Not at risk of bushfire	Low	213 Routine asset site maint. School 407 EM Plan (site), DEECD			Low	9		
6153		t Thorpdale & District Kindergarten	Bushfire	Same as Thorpdale Township	High	213 Routine asset site maint. School 407 EM Plan (site), DEECD	Unlikely	e l		O Z		
6154	Human Settlemen - SFP	t St Andrews Kindergarten, Warragul	Bushfire	Not at risk of bushfire	Low	213 Routine asset site maint. School 407 EM Plan (site), DEECD			Mo	9		
6155	Human Settlemen - SFP	t Oak St, Kindergarten, Drouin	Bushfire	Same as Drouin Township	Low	213 Routine asset site maint. School 407 EM Plan (site), DEECD	Unlikely	Moderate	Low	9		
6156	- SFP	South	Bushfire	Same as Neerim South Townships	High	213 Routine asset site maint. School 407 EM Plan (site), DEECD		Moderate	Medium	O _Z		
6157	Human Settlemen - SFP	t Grace Berglund Kindergarten, Warragul	Bushfire	Not at risk of bushfire	Low	213 Routine asset site maint. School 407 EM Plan (site), DEECD		1 1	Low			
6158	Human Settlemen - SFP	t Erica Pre-school	Bushfire	Same as Erica Township	High	407 EM Plan (site), DEECD 213 Routine asset site maint. School	Likely	erate	High			
6159	Human Settlemen - SFP	t Dulcie Harris Kindergarten, Warragul	Bushfire	Not at risk of bushfire	Low	213 Routine asset site maint. School 407 EM Plan (site), DEECD				9		
6160	Human Settlemen - SFP	t Drouin Kindergarten	Bushfire	Same as Drouin Interface	High	213 Routine asset site maint. School 407 EM Plan (site), DEECD	Possible	Moderate	Medium	O _Z		
6200	Economic	Agriculture-Dairy	Bushfire	Properties in fire affected areas only.	Very Hig	h 104 Agricultural management, CFA/DELWP	Possible	Moderate	Medium			Transport of milk in and out needs to be considered in fire affected areas
6200	Economic	Agriculture-Vineyards	Bushfire	Properties in fire affected areas only.	High	231 Burn Program, DELWP		l o	Medium			
6201	Economic	Browns Mill, Noojee	Bushfire	Same as township	High	212 Routine Asset Site maintenance, Other 405 Emergency water supply, Govt Agencies 409 EM Plan (site), Other						Dry and wet timber mill

www.bawbawshire.vic.gov.au Page 32 of 77

VFRR-B Asset Type Asset Type	Description	Risk Category	Likely Scenario based on the McArthu Forest Fire Danger Indices (FFDI) rating of 100	Raw Risk Rating	Existing Treatments	Likelihood	Consequence	Residual Risk	Treatment Recommendations	Treatment Priority	Detail/Comments
6202 Economic	Mount Toorongo Communications Tower	Bushfire	Surrounded by forest	Medium	231 Burn Program, DELWP 203 Crown land fuel reduction, DELWP 221 Powerline clearance, Telstra						SMR Emergency services Communications site
6203 Economic	Walhalla Goldfield Rail Line	Bushfire	Surrounded by forest	High	100 Community education/engagement, CFA 217 FMZ, DELWP 409 EM Plan (site), Other	Possible	Minor	Low	O _Z		
6205 Economic	Neerim Junction Communications Tower	Bushfire	Surrounded by grassed grassland	Low	212 Routine Asset Site maintenance, Other	Unlikely	Moderate	Low	O Z		Emergency Communications
6208 Economic	Longwarry Food Park	Bushfire	Same as township	Low	212 Routine Asset Site maintenance, Other 409 EM Plan (site), Other	Unlikely	Moderate	MO-	O _Z		
6211 Economic	Lardner Park Major Events	Bushfire	Surrounded by grassed grassland	Low	212 Routine Asset Site maintenance, Other 409 EM Plan (site), Other	Unlikely	O.		Q		Event site
6212 Economic	Ellinbank Research Station DELWP	Bushfire	Surrounded by grassed grassland	Medium	212 Routine Asset Site maintenance, Other 409 EM Plan (site), Other	Unlikely	Φ		O Z		
6213 Economic	Gippsland Rail Line	Bushfire	Surrounded by grassland	Very Higi	7209 Routine maintenance of rail line, Utility	<u>></u>			O Z		V/Line
6214 Economic	Hardwood Plantations	Bushfire		Extreme	205 Fuel hazard mngt, Other 231 Burn Program, DELWP 300 Ignition mngt, HVP Emergency water supply, 409 EM Plan (Site), Other 413 Fire Access Rd/Trk, Council			High			
6215 Economic	Softwood Plantations	Bushfire		Extreme	205 Fuel hazard mngt, Other 231 Burn Program, DELWP 300 Ignition mngt, HVP Emergency water supply, 409 EM Plan (site), Other 413 Fire Access Rd/Trk, Council			High			
3216 Economic	Drouin WPS	Bushfire	Need to discuss with Water Authority including confirmation of Treatments and Residual Risk	Low	300 Ignition mngt, HVP Emergency water supply, 409 EM Plan (site), Other 413 Fire Access Rd/Trk, Council 400 Fire Protection Plan, Other 406 EM Plan (site), Utility				O _Z		Gippsland Water
6217 Economic	Drouin West WWTP	Bushfire	Need to discuss with Water Authority including confirmation of Treatments and Residual Risk	Medium	103 Community ed/engagement, Utility 206 Fire haz mngt, Utility 214 Routine asset site maintenance Utility						Gippsland Water

www.bawbawshire.vic.gov.au Page 33 of 77

Asset Type Asset Type	Description	Risk Category	Likely Scenario based on the McArthur Forest Fire Danger Indices (FFDI) rating of 100	Raw Risk Rating	Existing Treatments	Likelihood	Consequence Residual Risk	Treatment Recommendations	Treatment Priority	Detail/Comments
6219 Economic	Willow Grove WTP	Bushfire	Need to discuss with Water Authority including confirmation of Treatments / and Residual Risk	Medium	103 Community ed/engagement, Utility 206 Fire haz mngt, Utility 214 Routine asset site maintenance, Utility 226 Roadside veg mngt, Private 400 Fire Protection Plan, Other 406 EM Plan (site), Utility					Gippsland Water
6222 Economic	Rawson WTP	Bushfire	Need to discuss with Water Authority including confirmation of Treatments / and Residual Risk	Medium	103 Community ed/engagement, Utility 206 Fire haz mngt, Utility 214 Routine asset site maintenance, Utility 226 Roadside veg mngt, Private 400 Fire Protection Plan, Other 406 EM Plan (site), Utility					Gippsland Water. Last burnt 2009.
6223 Economic	Rawson WWTP	Bushfire	Need to discuss with Water Authority including confirmation of Treatments / and Residual Risk	Medium	103 Community ed/engagement, Utility 206 Fire haz mngt, Utility 214 Routine asset site maintenance, Utility 226 Roadside veg mngt, Private 400 Fire Protection Plan, Other 406 EM Plan (site), Utility					Gippsland Water
6225 Economic	Neerim South (and Noojee) WTP	Bushfire	Need to discuss with Water Authority including confirmation of Treatments / and Residual Risk	Medium	103 Community ed/engagement, Utility 206 Fire haz mngt, Utility 214 Routine asset site maintenance, Utility 226 Roadside veg mngt, Private 400 Fire Protection Plan, Other 406 EM Plan (site), Utility					Gippsland Water Will impact Noojee
6226 Economic	Tarago Dam WPS	Bushfire	Need to discuss with Water Authority including confirmation of Treatments and Residual Risk	Low	103 Community ed/engagement, Utility 206 Fire haz mngt, Utility 214 Routine asset site maintenance, Utility 226 Roadside veg mngt, Private 400 Fire Protection Plan, Other 406 EM Plan (site), Utility		WO	Q		Gippsland Water
6227 Economic	Neerim South WWTP	Bushfire	Need to discuss with Water Authority including confirmation of Treatments / and Residual Risk	Medium	103 Community ed/engagement, Utility 206 Fire haz mngt, Utility 214 Routine asset site maintenance Utility					Gippsland Water
6228 Economic	Buin Buin HL WPS	Bushfire	Need to discuss with Water Authority including confirmation of Treatments and Residual Risk		103 Community ed/engagement, Utility 206 Fire haz mngt, Utility 214 Routine asset site maintenance, Utility 226 Roadside veg mngt, Private 400 Fire Protection Plan, Other 406 EM Plan (site), Utility					Gippsland Water
6229 Economic	Buln Buln High Level Tank	Bushfire	Need to discuss with Water Authority including confirmation of Treatments <i>I</i> and Residual Risk	Low	103 Community Ed/Engagement, Utility 206 Fire Haz Mngt, Utility 214 Routine Asset Site maintenance, Utility 226 Roadside Veg Mngt, Private 406 EM Plan (site), Utility		Low	Oz		Gippsland Water

Page 34 of 77

VFRR-B Asset ID Asset Libe	Description	Risk Category	Likely Scenario based on the McArthur Forest Fire Danger Indices (FFDI) rating of 100	Raw Risk Rating	Existing Treatments	Likelihood		Residual Risk		Treatment Recommendations	Treatment	Detail/Comments
6230 Economic	Warragul WTP	Bushfire	Need to discuss with Water Authority including confirmation of Treatments and Residual Risk	Medium	103 Community Ed/Engagement, Utility 206 Fire Haz Mngt, Utility 214 Routine Asset Site maintenance, Utility 226 Roadside Veg Mngt, Private 400 Fire Protection Plan, Other 406 EM Plan (site), Utility							Gippsland Water
6231 Economic	Warragul WWTP	Bushfire	Need to discuss with Water Authority including confirmation of Treatments and Residual Risk	Low	103 Community Ed/Engagement, Utility 206 Fire Haz Mngt, Utility 214 Routine Asset Site maintenance, Utility 226 Roadside Veg Mngt, Private 406 EM Plan (site), Utility			Low				Gippsland Water
6263 Economic	Trida Communications Tower	Bushfire	Surrounded by grassed grassland	Medium								CFA Communications, primarily
6264 Economic	Moondarra Reservoir Catchment	Bushfire	Need to discuss with Water Authority including confirmation of Treatments and Residual Risk		103 Community Ed/Engagement, Utility 206 Fire Haz Mngt, Utility 214 Routine Asset Site maintenance, Utility 226 Roadside Veg Mngt, Private 400 Fire Protection Plan, Other 406 EM Plan (site), Utility	Likely	Moderate	High		416 Fire Access Rd & Trk, DELWP	3	Last burnt 2006. Gippsland Water North catchments for drinking water Fire can affect water quality.
6265 Economic	Flavorite Foods	Bushfire	Surrounded by grassed grassland	Low	409 EM Plan (site), Other	Unlikely	Moderate		9			
6267 Economic	3GG Communications Towers	Bushfire		Medium	212 Routine Asset Site maintenance, Other 409 EM Plan (site), Other							AM Broadcasting Towers Hut essential for operations
6268 Economic	Princes Hwy	Bushfire	Will be impacted by fire at times which will result in its closure. However, impact in Baw Baw is low with alternate routes available.	High	223 Roadside veg mngt, VicRoads	Jnlikely	Minor	MO.	O _N			Frequency based per kilometres
6269 Economic	HWTS-SMTS No.1 Transmission Line	Bushfire	Need to discuss with SP AusNet	Very Higi	427 Fire Protection Plan, SP AusNet							Major supplier to Melbourne from power stations SP AusNet
6270 Economic	HWTS-SMTS No.2 Transmission Line	Bushfire	Need to discuss with SP AusNet	Very Higi	427 Fire Protection Plan, SP AusNet							Major supplier to Melbourne from power stations SP AusNet
6271 Economic	YPS-ROTS No.8 Transmission Line	Bushfire	Need to discuss with SP AusNet	Very Higi	h427 Fire Protection Plan, SP AusNet							Connected to Yallourn PS SP AusNet
6272 Economic	YPS-ROTS No.7 Transmission Line	Bushfire	Need to discuss with SP AusNet	Very Higi	427 Fire Protection Plan, SP AusNet							Connected to Yallourn PS SP AusNet
6273 Economic	YPS-ROTS No.6 Transmission Line	Bushfire	Need to discuss with SP AusNet	Very Higi	427 Fire Protection Plan, SP AusNet							Connected to Yallourn PS SP AusNet
6274 Economic	YPS-ROTS No.5 Transmission Line		Need to discuss with SP AusNet	Very Higi	427 Fire Protection Plan, SP AusNet							Connected to Yallourn PS SP AusNet
6275 Economic		Bushfire	Need to discuss with SP AusNet	Very Higi	h427 Fire Protection Plan, SP AusNet							SP AusNet
6276 Economic	Line	Bushfire	Need to discuss with SP AusNet	Very Higi	427 Fire Protection Plan, SP AusNet							SP AusNet
6277 Economic	HWTS-ROTS No.3 Transmission Line	Bushfire	Need to discuss with SP AusNet	Very Higi	h427 Fire Protection Plan, SP AusNet							Major supplier to Melbourne from power stations SP AusNet
6278 Economic	HWTS-CBTS No.4 Transmission Line	Bushfire	Need to discuss with SP AusNet	Very Higi	h 427 Fire Protection Plan, SP AusNet							Major supplier to Melbourne from power stations SP AusNet

<u>www.bawbawshire.vic.gov.au</u>
Page **35** of **77**

VFRR-B Asset Asset Lype	Description	Risk Category	Likely Scenario based on the McArthur Forest Fire Danger Indices (FFDI) rating of 100	1 64	Existing Treatments	Likelihood	Consequence	Aesidadi Risk	Treatment Recommendations	Treatmonic Priority Detail/Comments
6279 Economic	Fonterra, Darnum	Bushfire	Minor bushfire risk due to significant clearance distances. However, disruption to business will be due to loss of access to milk.	Low	212 Routine Asset Site maintenance, Other 405 Emergency water supply, Govt agencies 409 EM Plan (site), Other 404 FP & hyd installation & maintenance, LGA		Moderate	» (Disruption to business Processing plant
6281 Economic	Thorpdale WTP	Bushfire	Need to discuss with Water Authority including confirmation of Treatments and Residual Risk	Low	103 Community ed/engagement, Utility 206 Fire haz mngt, Utility 214 Routine asset site maintenance, Utility 226 Roadside veg mngt, Private 400 Fire Protection Plan, Other 406 EM Plan (site), Utility 409 EM Plan (site), Other		_			Gippsland Water
6294 Economic	Potato Seed Stock, Thorpdale	Bushfire	During fire activity vehicle movements need to be monitored in/out of potato seed properties.	Low	Vehicle movements to be considered in response planning.		30	200		DELWP Potato Cyst Nematode Biohazard Effects transportation through area.
6295 Economic	Thomson Powerline (Thomson-Aberfeldy- Walhalla)	Bushfire	Is vulnerable to bushfire	Medium						Melbourne Water
6296 Economic	Thomson HPS	Bushfire		Low			>	3 3		Melbourne Water
6297 Economic	Thomson (Drinking Water) Catchment, North Erica	Bushfire		Extreme						Low recovery as catchment still operational after fires however water needs to be treated more at plant. Melbourne Water
6298 Economic	Bells Portal WPS, Mount Baw Baw	Bushfire		Very High	7					Melbourne Water
6299 Economic	Tarago WTP	Bushfire	Need to discuss with Water Authority including confirmation of Treatments and Residual Risk	Very High	h409 EM Plan (site), Other					Melbourne Water
6300 Drinking Water Catchment	Tarago Water Catchment	Bushfire	Need to discuss with Water Authority including confirmation of Treatments and Residual Risk	Very High	ל					Low recovery as catchment still operational after fires however water needs to be treated more at plant. Melbourne Water. DELWP land manger
6301 Infrastructure	Tarago Reservoir WPS, Jindivick	Bushfire	Need to discuss with Water Authority including confirmation of Treatments and Residual Risk	High						Melbourne Water WP185
6302 Infrastructure	Blue Rock WPS, Willow Grove	Bushfire	Need to discuss with Water Authority including confirmation of Treatments and Residual Risk	Low	214 Routine asset site maintenance, Utility 400 Fire Protection Plan, Other 406 EM Plan (site), Utility		W.C.	A (Southern Rural Water
6303 Infrastructure	Blue Rock Lake, Willow Grove	Bushfire	Need to discuss with Water Authority including confirmation of Treatments and Residual Risk	Very High	214 Routine asset site maintenance, Utility					Southern Rural Water
6400 Environmental	Mount Baw Baw Wet Sub- Alpine Heathland, Mount Baw Baw AR	Bushfire		Very High	h217 FMZ, DELWP					Protected under EPBC Act and FFG
6404 Environmental	Uralla Nature Reserve	Bushfire	To be assessed by Baw Baw Shire	Extreme	216 Routine asset site maint. LGA 217 FMZ, DELWP					Endangered Millipede Located behind tip

Page 36 of 77

VFRR-B Asset De Asset Type	Description	Risk Category	Likely Scenario based on the McArthui Forest Fire Danger Indices (FFDI) rating of 100	Raw Risk Rating	Existing Treatments	Likelihood	Consequence	Residual Risk		Treatment Recommendations	Treatment Priority	Detail/Comments
6407 Environmental	Robin Hood Reserve,	Bushfire	To be assessed by DELWP	High	405 Emergency water supply, Govt agencies 424 Public Land Mngt Plans, DELWP/PV							DELWP and leased land and Committee of Management Last burnt 2009
6408 Environmental	Rokeby Flora and Fauna Reserve, Rokeby	Bushfire		High	424 Public Land Mngt Plans, DELWP/PV 425 Community activities/planning, Community Groups							Cultural trestle bridge within reserve with European heritage
6409 Environmental	Nangara Reserve, Jindivick	Bushfire		High	424 Public Land Mngt Plans, DELWP/PV							
6410 Environmental	Glen Nayook Reserve, Nayook	Bushfire		Low	424 Public Land Mngt Plans, DELWP/PV 425 Community activities/planning, Community Groups			Low	ON			
6411 Environmental	Hallora Reserve	Bushfire	Yet to be assessed	Low	424 Public Land Mngt Plans, DELWP/PV			9	z			
6603 Cultural	Walhalla Cultural Heritage	Bushfire	Same as Walhalla Township	Very High	Same as Walhalla Township	Possible		High				Whole town in Heritage Overlay
6604 Cultural	Windsor House St Johns Walk, Walhalla	Bushfire	Same as Walhalla Township	Very High	Same as Walhalla Township	Possible		High				Whole town in Heritage Overlay
6605 Cultural	Walhalla Bandstand	Bushfire	Same as for Walhalla Township	Very High	Same as for Walhalla Township	Possible		High				Whole town in Heritage Overlay
6606 Cultural	Rail Bridge, Walhalla	Bushfire				Possible	Major	High				
6607 Cultural	Thomson River Diversion Tunnel, Walhalla	Bushfire	Tunnel not at risk of bushfire					Low	Q N			Whole town in Heritage Overlay
6608 Cultural	Brunton's Bridge, Coopers Creek	Bushfire										
6609 Cultural	PS No. 1924, School Rd, Drouin	Bushfire	Same as Drouin Township			Unlikely	Moderate	Low	ON			
6610 Cultural	Warragul Railway Station	Bushfire	Not at risk of bushfire					Low	O N			
6611 Cultural	Warragul Drill Hall, Permewan Lane	Bushfire	Not at risk of bushfire					Low	9			
6612 Cultural	Timber Bridge, Bridge Rd, Crossover	Bushfire										
6613 Cultural	Noojee Trestle Bridge (wooden)	Bushfire		Very High	202 Burn Program, CFA/DELWP/LGA 212 Routine Asset Site maintenance, Other							DELWP
6616 Cultural	Tramway Bridge, Amor	Bushfire				-		\perp				
6617 Cultural	Walhalla Cemetery	Bushfire		Very Higi		Possible		High	ON N			Whole town in Heritage Overlay
6618 Cultural	Former Walhalla Post Office and Residence	Bushfire	Same as Walhalla Township	Very High	Same as Walhalla Township	Possible	Major	High	ON.			Whole town in Heritage Overlay

<u>www.bawbawshire.vic.gov.au</u>

Attachment A-2 Register of Assets at Risk - Structure Fire

Fire agencies respond to numerous residential and other structure fires each year across all areas of the state. Any such fire has the potential for catastrophic impact on individuals, families and the broader community. There is always the potential for life loss and significant economic and social impact. Fire agencies continually strive, along with their partner agencies (including local councils) to minimise the occurrence and impact of such fires and have in place broad ranging programs and response measures. In addition, legislation is in place that aims to reduce the occurrence and impact of structure fires in the community, including planning and building controls. Program information and advice is available from fire agency websites and offices. These tables therefore do not quantify the risk of human life loss as it is assumed that the potential for life loss is a constant. Instead, the consequence table considers economic loss and social disruption in the event of a structure fire.

Гуре	Class			A number of generic treatments exist which are applied across the state or municipality	g	eouendesuo) ent	
Asset Type	BCA CI	Description	Likely Scenario	Existing Treatments	Likelihood	Conseq	Potential Further Treatments	Treatm	Detail/Comments
Residential	la lb l0a	Private Dwellings in general - (including house, flat, unit, apartment, caravan, mobile home, private garage, and tenement)	Fire starting within the residence, typically as a result of: Naked flames including: candles oil burners open fires/solid fuel heaters, stoves Electrical faults including: wiring clothes dryers heaters electric blankets Human activity including: children playing with matches /lighters smoking unattended cooking clothes drying in front of heaters maintenance activities Fire starting within garage/carport/shed (with potential to spread to dwelling) typically as a result of: Human activity including: equipment use welding BBQ heater storage and use of flammable liquids smoking Oily rags, spontaneous combustion	 CFA coverage CFA JFAIP Program Community education, state/local Hydrant maint. Reticulated water supply Smoke alarms Water supply 	st Certain	Minor			
	la lb	Private Dwellings old stock, old estates - (including farming residence, house, flat, unit, private garage,	As above and; old electrical wiring	As above	Certain A	≥			
Residential	10a	and tenement)	weatherboard claddingpoor maintenance worksDYI renovations activity		ا يب ا	Minor High			
	la lb	Special Needs houses e.g. DHHS & other NGO providers:	 As for private dwellings plus: Clients may have varying perception of danger Client behaviour in response to fire incident may be unexpected. Transient population 	(PIP)Some sites will have smoke alarms monitored by a private company			Engage with NGO's to identify properties. PIP for all sites Targeted education/information programs?		
Residential				 DHHS sites have residential sprinkler systems DHHS sites have Fire Response Plans Some sites have staff during times of occupation 	Possible	Minor			

Туре	Class			A number of generic treatments exist which are applied across the state or municipality		ednence		nent /	
Asset Type		Description	Likely Scenario	Existing Treatments	Likelihood	Consec	Potential Further Treatments	Treatly Detail/Comm	nents
Residential/ SFP	9a	Hospitals- Alarmed Premises: West Gippsland Hosp, Warragul (including Mental Health Facilities) Neerim & District Soldiers Memorial Hosp.	Fire starting within the hospital, potentially as a result of: • Electrical faults including: • Wiring • Electrical Plant • Faulty equipment, including leads • Storage and use of gasses • Storage and use of chemicals • Human activity including: • Cooking • Laundry • Maintenance activities • Malicious/unapproved activity • Complex evacuation due to mobility and medical issues	 No smoking inside policy CFA coverage and Pre-Incident Plans Protected premise fire alarm system Sprinkler system EM (Site) Plan & procedures Fire safety inspection (as part Accreditation) Maintain essential service 24/7 staffing, staff training Water supply – reticulated Test & Tag, electrical equipment 	of <u>a</u>	Major High			
Residential/ SFP		Nursing Homes and Aged Care Facilities– Alarmed Premises: Warragul: Fairview Homes Fairview Rise Gracevale Lodge Cooinda Lodge Drouin: Lyrebird Village Amberlea Neerim South: Neerim & District Soldiers Memorial Hosp. Trafalgar: Trafalgar NH, Andrews House Non-Alarmed Premises:	Fire starting within the facility, potentially as a result of: • Electrical faults including: • wiring • electrical plant • faulty equipment, including leads • Storage and use of gasses • Storage and use of chemicals • Human activity including: • cooking • laundry • maintenance activities • malicious/unapproved activity Complex evacuation due to mobility and medical issues	 CFA coverage and Pre-Incident Plans 24/7 staffing, staff training EM (Site) Plan & procedures Fire safety inspection (as part Accreditation) Maintain Essential Service Fire alarm system as required by BCA Sprinkler system as required by BCA Test & Tag, electrical equipment Water supply – reticulated 	of	Moderate High	Night time staffing review		

<u>www.bawbawshire.vic.gov.au</u>
Page **39** of **77**

Туре	Class			A number of generic treatments exist which are applied across the state or municipality	b	eouenbe		ment	
Asset Type	BCA 0	Description	Likely Scenario	Existing Treatments	Likeliho	Suc	Potential Further Treatments	Treatm	Detail/Comments
	1a 9c	Aged Care facilities for people capable of independent living. Life style high density living e.g. over 55's retirement villages	Fire starting within the residence, typically as a result of: Naked flames including: candles oil burners	 CFA coverage Community education, state/local Hydrant maint. Reticulated water supply Smoke alarms 					
			 o open fires Electrical faults including: wiring, including leads overloading of power points clothes dryers heaters electric blankets Human activity including: smoking unattended cooking clothes drying in front of heaters 	Water supply					
Residential/ SFP			 maintenance activities Potential complexities due to: Building type/construction and proximity to other dwellings Mobility/health issues of residents Access constraints for firefighting purposes 		Almost Certain	Minor	High		
Residential/ SFP	10a	Caravan Parks (including moveable dwelling, tents and other facilities) e.g. El -Paso, Drouin Drouin CP Glen Cromie, Drouin West Rawson CP Settlers Rest, Longwarry Nth Warragul Caravan Park Neerim South CP Annexe	Fire starting within the, typically as a result of: Naked flames including: candles oil burners portable heaters (LPG, kerosene) Electrical faults including: wiring/overloaded power boards clothes dryers heaters electric blankets Human activity including: children playing with matches /lighters smoking unattended cooking clothes drying in front of heaters maintenance activities Vehicle fires spreading to structures	 CFA coverage and Pre-Incident Response Plans CFA Caravan Park Fire Safety 2012 guidelines⁷ EM (Site) Plan & procedures Maintain essential services Site maintenance Smoke alarms for moveable dwellings Staffing, staff training Water supply Test & Tag, park electrical equipment CFA Community Education with Park providers 	Possible	Minor			
Place of Public Assembly	9b	Early Learning & Child Care Centres Specialist Schools	Fire starting within the facility, potentially as a result of: • Electrical faults including: • wiring • electrical plant • faulty equipment, including leads • Human activity including: • cooking • equipment use • maintenance activities • Malicious/unapproved activity	 CFA coverage and Pre-Incident Response Plans EM (Site) Plan & procedures Maintain essential service Staff training, higher staffing levels Water supply Test & Tag, site electrical equipment 	Possible	Minor	Low		

⁷ <u>Caravan Park Fire Safety</u>

<u>www.bawbawshire.vic.gov.au</u>

Φ	(0			A number of generic treatments exist which are		92		뵨	
Asset Type	BCA Class	Description	Likely Scenario	applied across the state or municipality Existing Treatments	Likelihood	onseduence	Potential Further Treatments	Treatmen Priority	Detail/Comments
			Potential for added complexity due to unpredictable student behaviour			O			
Place of Public Assembly	9b	Schools &TAFE	Fire starting within the facility, potentially as a result of: • Electrical faults including: • wiring • electrical plant • faulty equipment, including leads • Storage and use of gasses • Storage and use of chemicals/flammable liquids • Human activity including: • cooking • laundry • equipment use • welding • spray painting • maintenance activities • oily rags, spontaneous combustion • Malicious/unapproved activity	CFA coverage and Pre-Incident Response Plans EM (Site) Plan & procedures Maintain essential service Staff training Water supply Test & Tag, site electrical equipment DEECD EM requirements	ole .	Major Hiah			
Place of Public Assembly/SFP	3	School Camps and accredited DEECD Camps Brighten Grammar	Fire starting within buildings, potentially as a result of: • Electrical faults including: • wiring • electrical plant • faulty equipment, including leads • Human activity including: • cooking • laundry • equipment use • maintenance activities • BBQ use adjacent to flammable structures • Malicious/unapproved activity	 CFA coverage and Pre-Incident Response Plans EM (Site) Plan, procedures, evac exercises Maintain essential service Staff training Water supply Test & Tag, site electrical equipment DEECD EM requirements 	9le	Minor	Establish which of the following camps are DEECD accredited: Labertouche Forrest Edge, Neerim East Rubicon, Nayook Summit, Trafalgar East Rawson Retreat, Rawson Tidsdale, Walhalla Allambee Camp, Allambee Reserve Cathrines Creek, Allambee Reserve		
<u></u>	3	Church/Scout Camps and non-accredited camps:		CFA coverage and Pre-Incident Response			Need to engage, site inspections.		
Place of		Caringal Scout Camp, Rawson		Plans Water supply (further investigation required)	Possible	Minor			
Place of Public Assembly / SFP	3	Hotels, Motels, Resorts, boarding schools, bunk houses with accommodation e.g. Commercial, Railway, Club Hotels, Warragul; Royal, Drouin Family Hotels, Drouin; View Hotel Commercial Hotel, Yarragon Criterion Hotel, Trafalgar Mountain River Lodge, Rawson Best Western Motels at Drouin & Warragul Edinburgh, Warragul, Freeway Motels, Warragul; Yarragon Motel Erica Hotel Out Post, Noojee	Fire starting within the facility, potentially as a result of: • Electrical faults including: o wiring o clothes dryers o heaters o electric blankets o electrical plant o faulty equipment, including leads • Human activity including: o cooking o laundry o maintenance activities o malicious/unapproved activity	 CFA coverage and Pre-Incident Response Plans 24/7 staffing, staff training EM (Site) Plan & procedures Fire alarm system as required by BCA Industry guidelines Maintain essential service Sprinkler system as required by BCA Test & Tag, site electrical equipment Water supply 	Possible	Minor			
9	3	Mount Baw Baw Resort	As above: Further assessment required				Staff training – designated response team - structural		DELWP Land
Place		(on site private electricity generation)	ruttiei assessitient iequirea	Hyd posn in resort with noses reach every building.	Possible	Minor	ieum - structurai		Manager

Page 41 of 77

Туре	Class			A number of generic treatments exist which are applied across the state or municipality	\ \ \ \ \ \ \ \ \ \ \ \ \ \ \ \ \ \ \	edneuce		nent	
Asset Type	BCA C	Description	Likely Scenario	Existing Treatments	Likelihood	Consec	Potential Further Treatments	Treatm Priority	Detail/Comments
				3 storey sprinklers BCA					
	9b	Entertainment sites	Fire starting within the facility, potentially as a result of:	CFA coverage					
		Alarmed premises*	Electrical faults including:	Maintain essential service					
		West Gippsland Arts Centre*, Warragul	o wiring	Staff training					
		Warragul Cinema Complex*	o clothes dryers	Water supply					
		Lardner Park (part)	o heaters	Fire alarm system as required by BCA					
<u>></u>		Non-Alarmed premises	o electrical plant	Industry guidelines					
Assembly		Butter Factory Theatre, Drouin	o faulty equipment, including leads	Sprinkler system as required by BCA					
SSe		Race Tracks	Human activity including:	CFA Pre-Incident Response Plans					
O A		Lardner Park (part)	o cooking						
Public		Non-Licenced Venues:	o laundry						
of Pt		e.g. halls, churches, social & sporting clubs, fishing	o use of decorations/props						
) g		clubs, library.	o maintenance activities		<u>p</u>				
Place		Licenced Venues:	o malicious/unapproved activity		Possible	Minor			
<u> </u>		e.g. hotels & night clubs, social & sporting clubs.		054	A P	> <u>9</u>			
	5	Commercial (retail, offices and commercial	Fire starting within the facility, potentially as a result of:	CFA coverage Tru (a):					
	5	business) – Alarmed premises:	Electrical faults including:	EM (Site) Plan & procedures					
	8	GHCG Offices Warragul	o wiring	Fire alarm system as required by BCA					
	5	Shire Offices, Warragul, Drouin & Trafalgar	o electrical plant	Maintain essential service Chaff traviaire as					
	8	Coles, Warragul & Drouin	o faulty equipment, including leads	Staff training Task & Task site electrical agricument (come)					
	9a =	Safeway, Warragul & Drouin	Storage and use of gasses Storage and use of aboreigned/flarenceable liquide	Test & Tag, site electrical equipment (some)					
	5	Aldi	Storage and use of chemicals/flammable liquidsHuman activity including:	Water supply CFA Pro Incident Response Plans					
	6a	Target complex, Warragul Drouin Central shopping complex	,. ,	CFA Pre-Incident Response Plans					
		DELWP at Ellinbank	Law and the control of the control o						
		Commercial (retail, offices and commercial	o launary o equipment use						
		business)	o maintenance activities						
		Includes:	Fire starting adjacent to, and spreading to buildings						
Public Assembly		CBDs, Warragul & Drouin	(waste bins)						
βeπ		Shopping strips, Trafalgar, Yarragon	Malicious/unapproved activity						
Ass		Veterinary	Potential for added complexity where joint						
읊		Supermarkets	commercial/residential use exists						
집		Hardware stores							
₽		Medical Centres			<u>o</u>				
Place		Giles Arcade			Sign	Minor			
풉		General stores			Possible	<u>≅</u> §			
	6a	General industrial buildings/businesses i.e.:	Fire starting within the facility, potentially as a result of:	CFA coverage					
		Motor engineers	Electrical faults including:	EM (Site) Plan & procedures					
		Vehicle body shops	o wiring	Fire alarm system as required by BCA					
		Engineering firms	o electrical plant	Maintain essential service					
		Prefabricated home construction	 faulty equipment, including leads 	Staff training					
		Electricians	Storage and use of gasses	Test & Tag, site electrical equipment (some)					
rio E		Furniture manufacturers	Storage and use of chemicals/flammable liquids	Water supply					
ans			Human activity including:						
/IIV			o cooking						
<u>a</u>			o laundry						
erc.			o equipment use			_			
Ĕ			o maintenance activities			. ∣ <u>Ξ</u>			
Commercial, /Industrial			Fire starting adjacent to, and spreading to buildings		ikely	Minor			
			(waste bins)		<u> ∺</u>	$\bar{\Sigma} \mid 2$			

<u>www.bawbawshire.vic.gov.au</u>
Page **42** of **77**

ype	Class			A number of generic treatments exist which are applied across the state or municipality	ğ	edneuce		ent	
Asset Type	BCA C	Description	Likely Scenario	Existing Treatments	Likelihood	Consequ	Potential Further Treatments	Treatm	Detail/Comments
			Malicious/unapproved activity						
Commercial, /Industrial		Agricultural Production: Also includes: Flavorite Tomatoes Cool Stores Winery's Flower growers	As above	As above	Likely	Minor	Medium		
Commercial, /Industrial	8	Timber production: Drouin West Timber Green Mill, Shady Creek George Morgan Mill, Erica Browns Mill, Noojee	Fire starting within the facility, potentially as a result of: • Electrical faults including: • wiring • electrical plant • faulty equipment, including leads • Storage and use of gasses • Storage and use of chemicals/flammable liquids • Human activity including: • cooking • laundry • equipment use • maintenance activities • Fire starting adjacent to, and spreading to buildings (waste bins) • Malicious/unapproved activity	 CFA coverage EM (Site) Plan & procedures Fire alarm system as required by BCA Maintain essential service Staff training Test & Tag, site electrical Equip. (some) Water supply DELWP/CFA permits for waste pit burns 	0		LOW		
Industry	8	Livestock Production: including barns, stables, haystacks	Fire starting within the facility, potentially as a result of: • Electrical faults including: • wiring • electrical plant • faulty equipment, including leads • Storage and use of gasses • Storage and use of chemicals/flammable liquids • Human activity including: • cooking • laundry • equipment use • maintenance activities • Fire starting adjacent to, and spreading to buildings (waste bins) • Malicious/unapproved activity	CFA coverage Fire prevention inspections	6	Minor			
Industry	8	Dairy Product Manufacturing general: Also includes: Jindi Cheese Tarago Cheese	Fire starting within the facility, potentially as a result of: • Electrical faults including: • wiring • electrical plant • faulty equipment, including leads • Storage and use of gasses • Storage and use of chemicals/flammable liquids • Human activity including: • cooking • laundry • equipment use • maintenance activities	 CFA coverage BCA specific requirements EM (Site) Plan & procedures Fire alarm system as required by BCA Maintain essential service No smoking policy Staff training Test & Tag, site electrical equipment (some) Water supply 	Θ.	Minor			

<u>www.bawbawshire.vic.gov.au</u>
Page **43** of **77**

Asset Type	Class			A number of generic treatments exist which are applied across the state or municipality	Likelihood	edneuce		atment rity	
Asse	BCA	Description	Likely Scenario	Existing Treatments	Likelii	Conse	Potential Further Treatments	Detail/Con	nments
			 Fire starting adjacent to, and spreading to buildings (waste bins) Malicious/unapproved activity 						
Industry	8	Fonterra – Alarmed premises, Darnum Dust Explosion (milk drying plant)	As above plus: • Dust explosion (milk drying plant)	As above plus: Fire alarm and sprinkler systems CFA Pre-Incident Response Plans	Possible	Minor			
Industry	8	Longwarry Food Park Dust Explosion (milk drying plant)	As above plus: • Dust explosion (milk drying plant)	As above plus: Fire alarm and sprinkler systems	0	Jor			
Industry		Manufacturing Property: Also includes: Drouin Industrial Park Warragul Industrial Area VIP Packaging Dry Pac Pure Harvest, Drouin	Fire starting within the building, potentially as a result of: • Electrical faults including: • wiring • electrical plant • faulty equipment, including leads • Storage and use of gasses • Storage and use of chemicals/flammable liquids • Human activity including: • equipment use • welding • manufacturing operations • spray painting • oily rags, spontaneous combustion • materials handling • maintenance activities • Malicious/unapproved activity	 CFA coverage EM (Site) Plan & procedures Fire alarm system as required by BCA Maintain essential service Staff training Test & Tag, site electrical equipment (some) Water supply 		Minor			

<u>www.bawbawshire.vic.gov.au</u>
Page **44** of **77**

Attachment A-3 Register of Assets at Risk – Fires Involving Chemicals

,ype	Fires involving chemicals listed in this fire behaviour more complex, severe on NB: They do not relate to gases or fuel		A number of generic treatments exist which are applied across the state or municipality, and as such are not listed against each asset listed below but are listed in Part 5 of the MFMP	poo	eouenbesuo		
Asset Type	Description	Likely Scenario	Existing Treatments	ikelihood	esuc	Treatment Recommendations	Detail/Comments
Industrial/ Commercial	Fires involving stored chemicals, includes large agricultural supply businesses	Structure fire start, chemical involvement adding additional complexity to Incident management.	 CFA coverage EM (Site) Plans Code of Practice for the Storage and Handling of Dangerous Goods No.27 National Code of Practice for the Placarding of Chemical Stores Agricultural Chemical Users Permit – DELWP Chemical Safety Self-Assessment Tool - Worksafe 		0	Wedinine indutions Wedinine indutions	Indicative assessment only Chemicals (agrichemicals) include fuels, solvents, pesticides, herbicides, fungicides, fertilisers and veterinary drugs e.g. Glyphosate Aluminium/Zinc phosphide – fumigant Organophosphates Pyrethroids Methyl bromide Sodium Fluoroacetate – '1080' baits Strychnine Paraquat, Diquat Cresol Alkaline and acid-cleaning agents Formalin Nutritional supplements – selenium and copper Livestock vaccines.
Industrial/ Ir	Fires involving sites with large use of refrigerants	Structure fire start, refrigerant involvement adding additional complexity to Incident management.	CFA coverage	Possible	Moderate	Medium	Indicative assessment only
Industrial/ Commercial	Fires involving transportation of chemicals	Vehicle accident/fire, chemical involvement adding additional complexity to Incident management.	 CFA coverage Australian Code for the Transport of Dangerous Goods by Road and Rail Composite Warning Placards Emergency Procedure Guide AS 1678 VicRoads Chain of Responsibility inspections/searches 		Moderate	Potential for longer term environmental impact	Indicative assessment only
Industrial	Water Treatment Plants www.ofite.com/msds	Structure fire start involving storage of Sodium Hypochlorite (non-flammable) and oxidising agents.	 CFA coverage Composite Warning Placards EM (Site) Plans Code of Practice for the Storage and Handling of Dangerous Goods No.27 National Code of Practice for the Placarding of Chemical Stores 	Possible	Minor		
Commercial	Caltex Depot Dry Pac VIP Packaging	Fire involving flammable liquid. Improper storage of chemicals.	 CFA coverage Composite Warning Placards Emergency Procedure Guide AS 1678 Code of Practice for the Storage and Handling of Dangerous Goods No.27 	9			

<u>www.bawbawshire.vic.gov.au</u>
Page **45** of **77**

Attachment B-1 - Hazard Trees Identification (Electricity Safety Act 1998)

Hazard trees – identification and notification procedures

Section 86B of the *Electricity Safety Act 1998* (ES Act) provides the obligations for municipal councils;

Municipal fire prevention plans must specify procedures for the identification of trees that are hazardous to electric lines

- a) procedures and criteria for the identification of trees that are likely to fall onto, or come into contact with, an electric line (hazard trees); and
- b) procedures for the notification of responsible persons of trees that are hazard trees in relation to electric lines for which they are responsible.

The procedures outlined in this section of the MFMP seek to address the requirement detailed above. Each responsible person should have its own internal procedure regarding the steps that will be taken when it receives notification of a potentially hazardous tree.

What is a hazard tree?

According to the ES Act, a hazard tree is a tree which 'is likely to fall onto, or come into contact with, an electric line'.

The Electricity Safety (Electric Line Clearance) Regulations 2010 further provide that a responsible person may cut or remove such a tree 'provided that the tree has been assessed by a suitably qualified arborist, and that assessment confirms the likelihood of contact with an electric line having regard to foreseeable local conditions.

Due to legal requirements which require a clearance space be maintained around an electric line, hazard trees are usually located outside the regulated clearance space. Despite being outside the clearance space, the tree may still have the potential to contact the line due to its size or because of a structural fault or weakness which renders part, or all of the tree likely to contact or fall onto the line.

Who is responsible for a hazard tree?

Under the ES Act, the person responsible for maintaining vegetation and clearance space around power lines is referred to as the 'responsible person'. This includes responsibility for keeping the whole or any part of a tree clear of the line.

Under the ES Act, responsibility is allocated between distribution businesses, other owners of electricity infrastructure, land owners and occupiers for clearance of private power lines, public land managers where they are identified as the responsible person such as municipal councils, DELWP and Regional Roads Victoria.

Responsible Persons within Baw Baw Shire Council

There are a number of organisations that have responsibility for line clearance in Baw Baw Shire including:

- AusNet Services
- Regional Roads Victoria
- Baw Baw Shire Council

There is only one electricity distribution business in Baw Baw Shire Council.

There are two Declared Areas (as per Section 81 of the ES Act) within Baw Baw Shire in the towns of Warragul and Drouin, where the responsibility lies with Council to identify, assess and remedy any hazardous tree that falls within the Declared Area.



Figure 1 - latitude -38.17715793, longitude 145.929386



Figure 2 - latitude -38.17660492, longitude 145.929613

Other relevant information

Responsible persons, other than private persons, must have an electric line clearance management plan in place for areas for which they have responsibility. Refer *Electricity Safety* (*Electric Line Clearance Regulations 2010*).

Procedures and criteria for identifying hazard trees

In the course of everyday duties, potentially hazardous trees may come to the attention of Council staff or volunteer members of the entities with representation on the MFMPC, staff of the distribution business(es) or other persons, including members of the public.

There are a range of factors which may indicate that a tree is a hazard tree. That is, a tree which is likely to fall onto, or come into contact with, an electric line. Some of these factors will be obvious when looking at the tree but many may only be apparent when the tree is assessed by a person with specific expertise and training, such as an arborist.

The following criteria may be used to assist in identifying a hazard tree:

- The size of the tree suggests that it is likely to come into contact with the electric line, for example because it appears to be encroaching or growing into the line clearance space.
- There is an excessive lean on the tree, or branches hanging off the tree and the tree is in proximity to an electric (power) line.
- The size or appearance of the tree suggests it could come into contact with the line including under foreseeable local conditions.

If a potentially hazardous tree is identified, the notification procedure outlined below should be followed. Where a responsible person becomes aware of a potentially hazardous tree for which they have responsibility, they must follow their own applicable internal procedure and the notification procedure described below does not apply.

Procedures and criteria for notifying hazard trees

To ensure that information regarding potentially hazardous trees is captured in an efficient manner and, as appropriate, referred to the responsible person for action, the following procedure for the notification of hazardous trees should be followed:

- The organisation with responsibility for the highest percentage of lines within the municipality (the primary responsible person) is SP AusNet and therefore the person to whom potentially hazardous trees should be reported if the hazardous tree is identified outside of the Declared Area.
- The organisation with the responsibility for power lines that fall within the Declared Area is Baw Baw Shire Council.
- Where any person becomes aware of or receives a report of a potentially hazardous tree
 within the municipality, this should be referred to AusNet Services in the first instance and
 Baw Baw Shire Council if the potential hazard tree is within the Declared Area townships of
 Warragul or Drouin. Where the Committee becomes aware of, or receives a report of, a
 potentially hazardous tree within the municipality, this must be referred to AusNet Services
 or Baw Baw Shire Council.
- Reports of potentially hazardous trees must be provided to either AusNet Services or Baw Baw Shire Council for action as soon as practicable. Reports must include, as far as practicable;

- The name and contact details and any relevant qualifications where known of the person making the report;
- As much detail as possible about the location of the tree (including, where known, GPS coordinates, details of numerical/name plate on nearest pole, name of nearest road or crossroads, closest landmark, whether tree is on private land or road reserve etc.);
- A description of the tree (including, if known, the genus and species of tree);
- The primary reasons given for the tree being identified as potentially hazardous (e.g. tree is in proximity to an electric line AND there is evidence of structural weakness and/or excessive lean and/or appears to be encroaching into line clearance space etc.); and
- An indication of whether or not urgent action is required.
- AusNet Services or Baw Baw Shire Council must take all necessary steps to advise the
 person responsible for the tree that it may be hazardous where they are not the
 responsible person.

Primary Responsible Person Representative (PRPR)

For the purposes of this part of the Plan, the primary responsible person for potential hazardous trees within the Declared Area is Baw Baw Shire Council. Contact details for the Baw Baw Shire Council, are as follows:

Agency name	Baw Baw Shire Council
Position title of contact person	Municipal Fire Prevention Officer
Telephone Number	03 5624 2411
Email address	mfpo@bawbawshire.vic.gov.au
After Hours Number	03 5624 2411

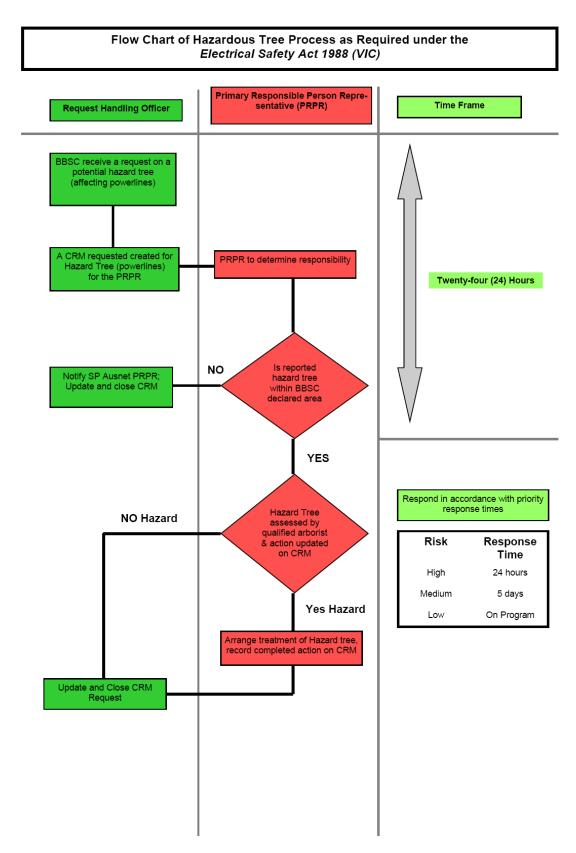
For the purposes of this part of the Plan, the primary responsible person for areas outside of the Declared Area is SP AusNet. Contact details for AusNet Services are as follows:

Agency name	AusNet Services (contracting Select Solutions)
Position title of contact person	Peter Scotto
Telephone Number	03 9237 4419 or 0408 403 749
Email address	peter.scotto@select-solutions.com.au
After Hours Number	03 9237 4419

Procedures for Notification of Responsible Persons

Where a potentially hazardous tree has been reported to Baw Baw Shire Council or AusNet Services or another responsible person, the procedure outlined below should be followed.

AusNet Services and all responsible persons should put in place, mutually agreed arrangements for the manner in which reports of potentially hazardous trees are passed on to responsible persons.



Reporting Timelines

AusNet Services should provide reports to the relevant responsible person as soon as practicable in circumstances where:

- the potentially hazardous tree is located within a high bushfire risk area (as per Section 80 of the ES Act) and the potentially hazardous tree is reported during the fire danger period declared under the CFA Act; or
- the report indicates that there is an imminent danger that the tree will contact or fall onto lines as a result of minor environmental changes.

The potentially hazardous tree must be referred to the relevant responsible person for action as soon as possible, and by close of the next business day.

Each responsible person (other than the primary responsible person) must provide SP AusNet with contact details of the person (position title) who reports should be provided. It is the responsibility of each responsible person to ensure that SP AusNet is provided with up-to-date contact details.

Register

It is recommended that SP AusNet maintain a register in which all notifications are recorded together with the date of receipt of the notification and the date the notification was reported to the responsible person.

It is recommended that responsible persons also maintain a register of notifications received of hazardous trees for which they are the responsible person.

Primary Responsible Person Consultation

The Committee notes that AusNet Services as the Primary Responsible Person was consulted in relation to the development of these procedures.

Procedure for Baw Baw Shire Council and hazard trees in the Declared Area

Report comes into council (either through external agency/organisation, member of the public or internal staff/contractors) of hazard tree likely to fall or come into contact with powerlines.

Hazard tree is logged into CRM and is assigned to the PRPR. PRPR determines who is responsible for the hazard tree. If the Hazard tree is in the Declared Area of either Warragul or Drouin the hazard tree is assessed and designated into one of the following categories:

- Hazard Tree (assessed)
- Not a Hazard Tree (assessed)

If the tree is not a hazard tree, then it is closed off in CRM.

If the tree is a hazard tree, then the PRPR is required to action a process to have the hazard tree treated i.e., trimmed or removed) and update CRM as appropriate.

Once the identified hazard tree has either been treated, deemed safe or completely removed, the assessor is again required to update CRM as such. Once the 'end point' has been reached for each individual tree, sign off is required within CRM to ensure each individual tree is closed off.

Attachment B-2 - Community Information Guides - Bushfire

Location	CIG Name	CIG Approved
Noojee	Noojee	Sep 2017
Tanjil Bren	Tanjil Bren	Sep 2017
Erica and Rawson	Erica Rawson	Sep 2017

Community Information Guides (CIG)- Bushfire (formerly known as Township Protection Plans) are a key source of information for the community and an important tool to emphasise the shared responsibility between the community, fire services and local government.

Guides have been developed for a number of communities statewide that are deemed to be at risk of bushfire or grassfire.

Your CIG provides important direction and information for communities to assist with planning before, during and after a fire. CFA advises that everyone should have a written Bushfire Survival Plan. For more information and to develop your plan, attend a community meeting in your area or online.

Attachment B-3 - Neighbourhood Safer Places/Place of Last Resort

Neighbourhood Safer Places/ Places of Last Resort (NSPS/PLR) are identified buildings or spaces within the community that may afford some protection from radiant heat, the biggest killer during bushfire. They are a place of last resort in emergencies only, to be used when individual Bushfire Survival Plans fail.

NSPs/PLR do not offer guaranteed ultimate safety. Relocating to an NSPs/PLR also carries a level of risk including death. Please be aware of the following risks associated with NSPs/PLR:

- Going to a NSPs/PLR is an option of last resort when other plans have failed.
- NSPs/PLR is not an alternative to planning to either leaving early or staying and actively defend your property.
- They are not inherently "safe" places during a bushfire and will not guarantee your safety.
- Many houses will provide more effective protection than NSPs/PLR.
- Travelling to a NSPs/PLR during a fire is dangerous. Visibility may be poor due to heavy smoke. The roads may be blocked due to traffic congestion, fallen trees, collisions or emergency vehicles.
- There is no guarantee that you will not be injured or killed by fire or radiant heat when travelling to or sheltering at a NSPs/PLR.
- While emergency services will make every effort to protect people sheltering at NSPs/PLR, there is no guarantee that emergency services will be present.
- There will generally be limited parking. Large numbers of vehicles may further compromise what little protection the area affords.
- No amenities (e.g. food, drinks, and toilets) will be provided.
- It may not provide shelter from smoke and embers.

NSPS/PLR have been assessed by CFA against NSPs/PLR report assessment guidelines. It then becomes the responsibility of Council to endorse and maintain the NSPs/PLR.

NSPs/PLR's are reviewed annually to ensure they still meet the municipal safer places criteria.

Please Note: There are no NSPS/PLR in Baw Baw Shire.

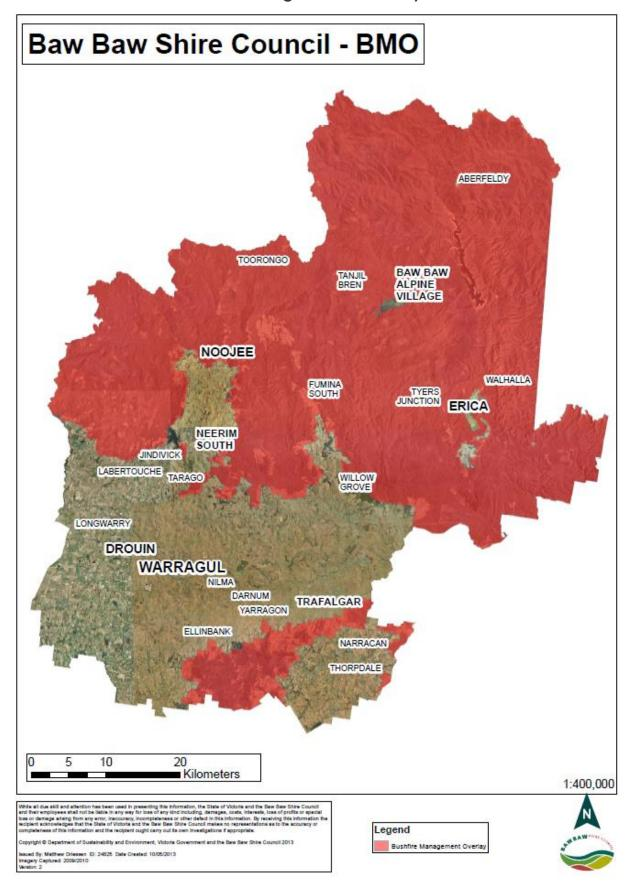
Attachment B-4 – Community Fire Refuges

There are no Community Fire Refuges in Baw Baw Shire.

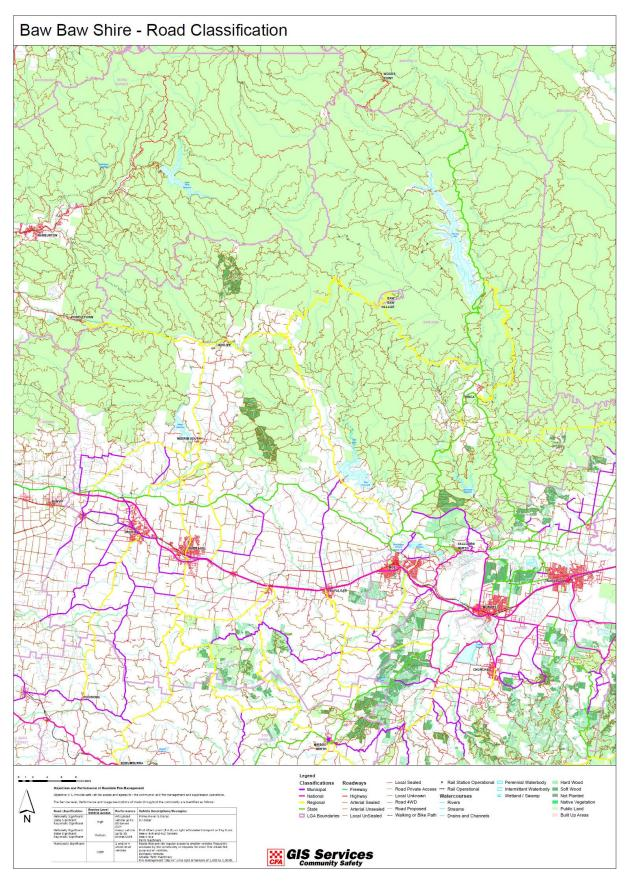
Attachment C - Maps

Мар No.	Map Title	Map Owner and Link
1	Baw Baw Shire Bushfire Management Overlay	BBSC
2	Baw Baw Shire Road Classification	CFA VFRR-B
3	Human Settlement (Assets at Risk - Bushfire)	CFA VFRR-B
4	Economic (Assets at Risk - Bushfire)	CFA VFRR-B
5	Environmental (Assets at Risk - Bushfire)	CFA VFRR-B
6	Cultural/Heritage (Assets at Risk - Bushfire)	CFA VFRR-B
7	Baw Baw Shire Fire Infrastructure	DELWP

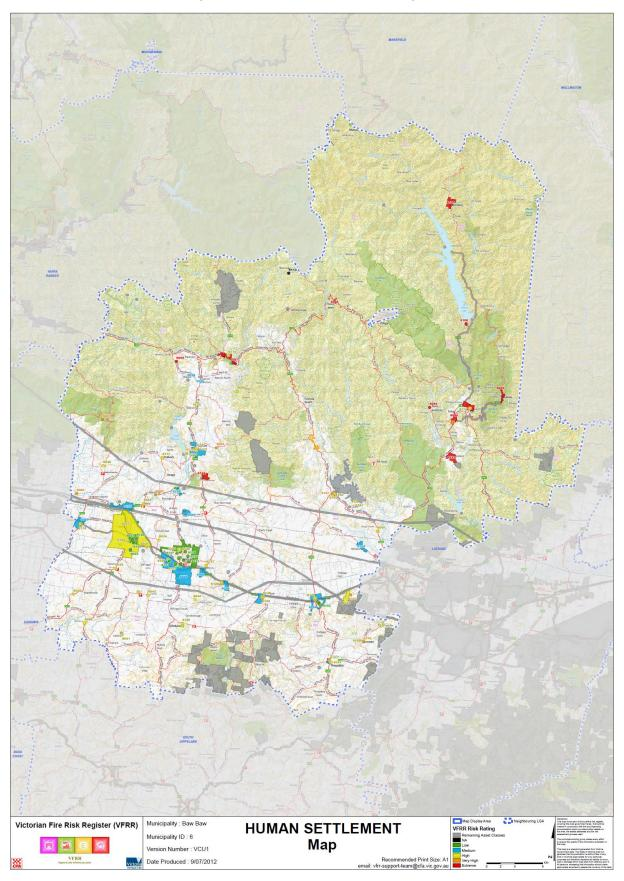
Map 1: Baw Baw Shire Bushfire Management Overlay



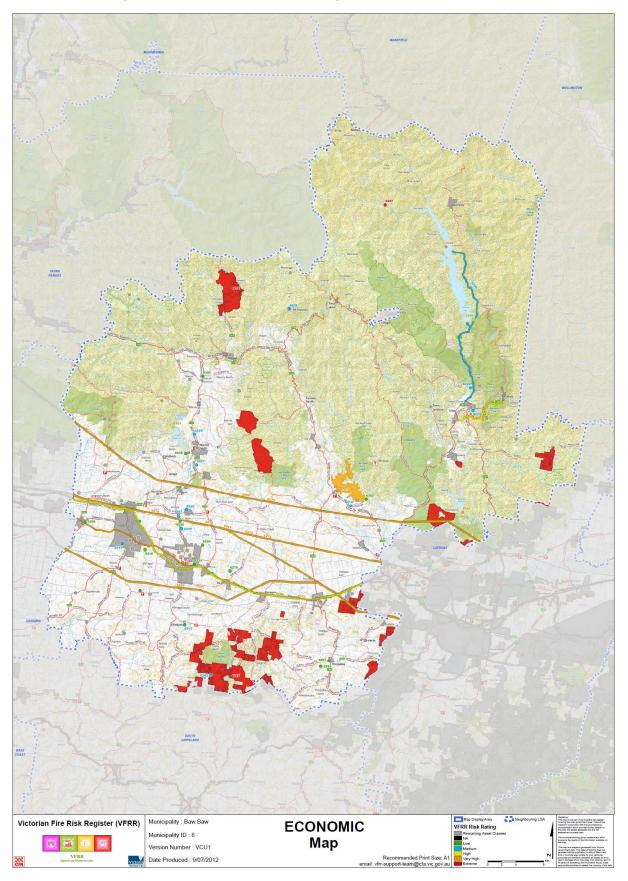
Map 2: Baw Baw Shire: Road Classification



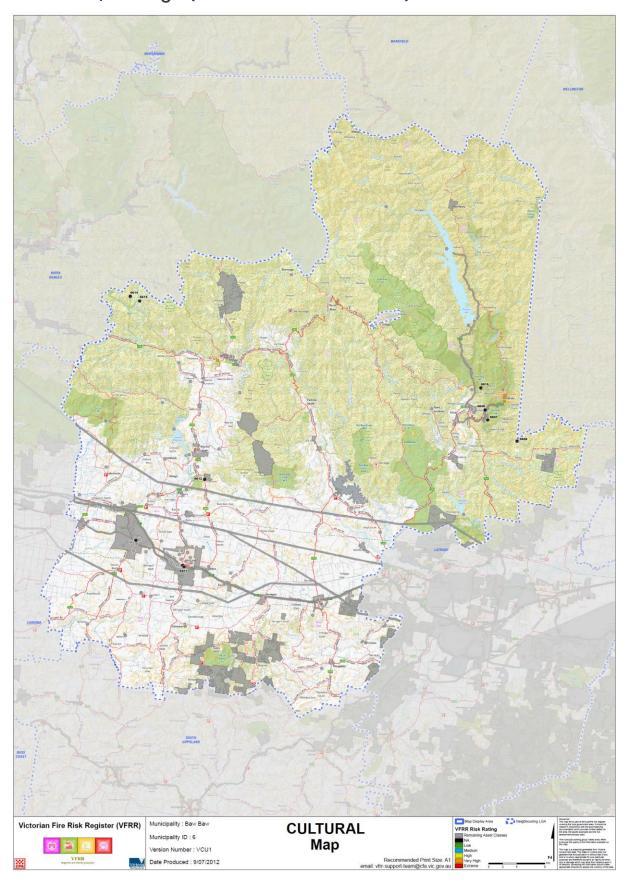
Map 3: Human Settlement (Assets at Risk - Bushfire)



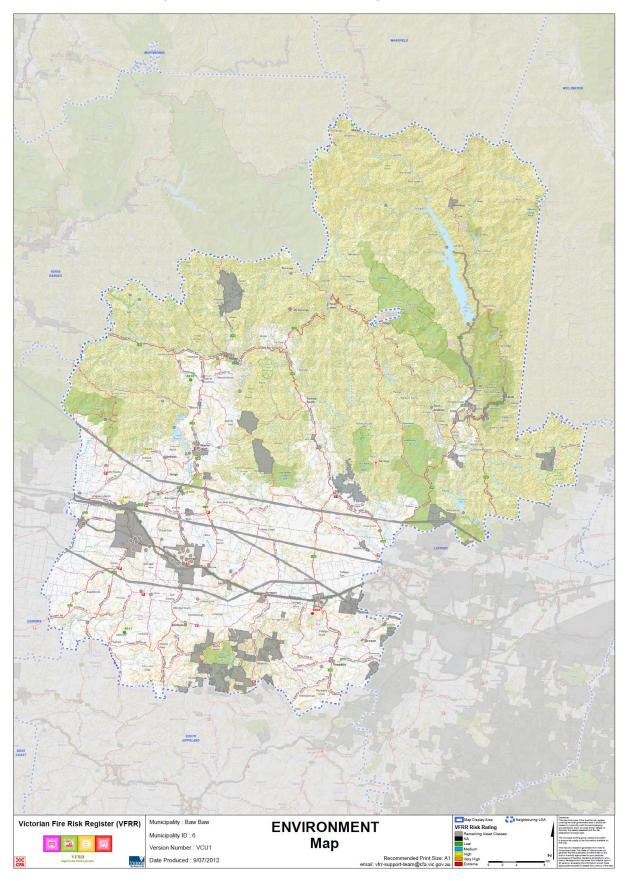
Map 4: Economic (Assets at Risk - Bushfire)



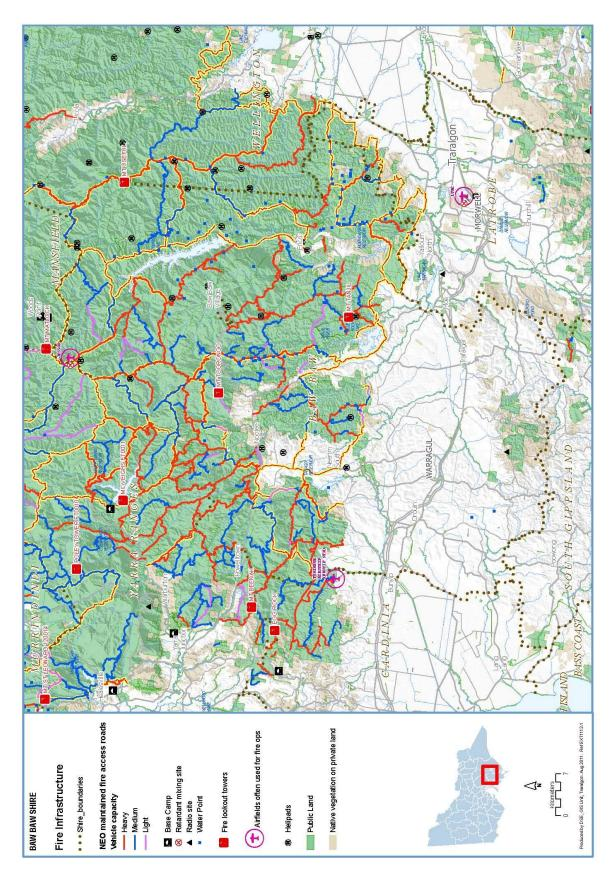
Map 5: Cultural/Heritage (Assets at Risk - Bushfire)



Map 6: Environmental (Assets at Risk - Bushfire)



Map 7: Baw Baw Shire Fire Infrastructure



Attachment D – Links to other plans

Quick Find by	Owner	Plan Name and Year Issued (Amended)	Year Issued /	Plan	Multi-	Links to Business Plans for	Fire	Fire use
Organisation type			Plan Life	purpose	agency	resource allocation	hazards	
Municipality	Baw Baw Shire	Electric Line Clearance Tree Management Procedures		Tactical	Yes	Yes	Bushfire	Preparedness, Prevention
	Council							
Municipality	Baw Baw Shire	Fire Prevention Works Plans			No	Yes	Bushfire	Preparedness, Prevention
, ,	Council							
Municipality	Baw Baw Shire	MFPP - Walhalla Goldfields Railway Plan						
	Council							
Municipality	Baw Baw Shire	MFPP - Walhalla Sub Plan						
	Council							
Municipality	Baw Baw Shire	Municipal Emergency Management Plan	2009 - 3	Strategic	Yes	Yes	All	Response, relief and
	Council			Tactical				recovery
Municipality	Baw Baw Shire	Municipal Planning Scheme	n/a	Strategic	Yes	Yes	All	
	Council							
Municipality	Baw Baw Shire	Recovery Plan	- 3	Strategic	Yes	Yes	All	Recovery
	Council			Tactical				<u> </u>
Municipality	Baw Baw Shire	Roadside Management Plan						Prevention, Preparedness
	Council				\ \ \ \ \ \ \ \ \ \ \ \ \ \ \ \ \ \ \		5 10	
Fire Service	CFA	Roadside Fire Management Guidelines		Tactical	Yes	No	Bushfire	Prevention
Fire Service	CFA: District 8,	District Operational Management Plans	Y - 3	Strategic	Yes	No	All	Response
Fine Orania.	District 9	Production to Discourse OFA Indicated as Income DID's Constitution (Constitution that a literature)		To all and	V	N.	AII	D
Fire Service	CFA: District 8,	Pre-Incident Plans - CFA brigades have PIP's for significant risk within their area,		Tactical	Y	No	All	Response
Fire Service	District 9 CFA: District 9	including schools, hospitals, places of accommodation and industrial/chemical risks.	Y? - 3	Ctratagia	Y	N	All	Dognana
CMA	CFA. DISTRICT 9	Regional Operational Management Plans Regional Catchment Strategy	Y - 6	Strategic	No	N Yes	All	Response
	DEECD		1 - 0	Strategic	N/a		Bushfire	Dagagaga
Schools		Bushfire at Risk Register - <u>Bushfire At-Risk Register</u> Code Red Closures (plan)		Tactical	N/a	No		Response
Schools	DEECD		V	Tactical	N/G	No	All	Response
Emergency Services Organisation	DHS	Gippsland Regional Recovery Plan	Y	Tactical		Yes	All	Recovery
Fire Service	DELWP	Code of Practice for Fire Management on Public Land 2012	2012		No	No	Bushfire	Preparedness, Prevention, (Ecological)
Fire Service	DELWP	Fire Operations Plan - Gippsland	Annually, 3 Yrs	Strategic	Yes	Yes	Bushfire	Preparedness,
Fire Comice	DELIMB	Cinneland Degianal Fire Drataction Dlan (sever all Districts)	rolling	Tactical	Voc		Dualativa	Prevention, (Ecological)
Fire Service	DELWP	Gippsland Regional Fire Protection Plan (cover all Districts)	1999 - 10		Yes		Bushfire	Preparedness, Prevention
Fire Service	DELWP	Road Management Plan			Nie	N-	D. valativa	Due a sure de e e e
Fire Service	DELWP/PV	Conservation Reserves Management Strategy			No	No	Bushfire	Preparedness, Prevention, (Ecological)
Fire Service	DELWP	Profile of Bushfire Risk Within Baw Baw Shire	2015 July	Strategic	Yes		Bushfire	Preparedness, Prevention
	DELWP/VF	MOU for Fire Ready	2013 July		162		Bushfire	rrepareariess, rrevention
Forestry DELWP	DELWP/ VF	Emergency Management Partnership MOU 2009		Strategic			DUSHIILE	
Plantations	HVP	Fire Protection Plan – Strategic Document					Bushfire	Preparedness, Prevention
FIGHTGUOTIS	ПУГ	Fire Operations Folders					DUSHIIIE	rrepareuriess, rrevendon
		HVP/CFA Forest Industry Brigade Agreement						
Plantations	HVP	Fire Strategy and Management Plan	2011 – 1	Strategic	Yes		Bushfire	Response
Plantations	HVP	HVP Plantations Fire Management Strategy January 2011 Mount Worth Fire Suppression	2011 – 1	Strategic	No	Yes	Bushfire	Response
Tiditidions	11101	Plan Map	2011	Tactical	NO	103	Dustille	Response
Plantations	HVP	HVP Plantations Fire Management Strategy January 2011 Neerim Fire Suppression Plan	2011 – 1	Strategic	N	Υ	Bushfire	Response
		Мар		Tactical				
Plantations	HVP	HVP Plantations Fire Management Strategy January 2011 Thorpdale Fire Suppression	2011 – 1	Strategic	N	Υ	Bushfire	Response
		Plan Map		Tactical				

www.bawbawshire.vic.gov.au Page 63 of 77

Quick Find by Organisation type	Owner	Plan Name and Year Issued (Amended)	Year Issued / Plan Life	Plan purpose	Multi- agency	Links to Business Plans for resource allocation	Fire hazards	Fire use
Alpine Resort	Mount Baw Baw Alpine Resort	Mount Baw Baw Alpine Resort Emergency Plan						
Emergency Services Organisation	Police	Divisional Emergency Response Plans	Y - 2		Yes		All	Response
Emergency Services Organisation	Police	Gippsland Emergency Response Plan 2011			Yes		All	Response
Electricity Utility	SP AusNet - Distribution	Bushfire Mitigation Manual				No	Bushfire	Preparedness, Prevention
Electricity Utility	SP AusNet - Distribution	Bushfire Mitigation Plan	Y- 1	Strategic	No	Yes	Bushfire	Preparedness, Prevention
Electricity Utility	SP AusNet - Distribution	Bushfire Mitigation Procedures & Form Vegetation Management Plan & Procedures					Bushfire	Preparedness, Prevention
Electricity Utility	SP AusNet - Distribution	Bushfire Mitigation Strategy					Bushfire	Preparedness, Prevention
Electricity Utility	SP AusNet - Transmission	Guidelines for the Safety of Fire & Emergency Services Operating in the Vicinity Extra High Voltage Transmission Assets					Bushfire	Response, Recovery
Electricity Utility	SP AusNet - Transmission	Network Management Plan						
Electricity Utility	SP AusNet - Transmission	Transmission line Maintenance plans (Regional subset of State)	Y - 1	Strategic	No	Yes	Bushfire	
Electricity Utility	SP AusNet - Transmission	Vegetation Management Plan & Procedures					Bushfire	Preparedness, Prevention
Telco Utility	Telstra	Asset Protection Plans	Y - 1	Strategic Tactical	No	Yes	All	Preparedness, Prevention
Roads	VicRoads	Roadside Management Strategy		Strategic	No	Yes	Bushfire	Preparedness, Prevention
Rail	V/Line	Corridor Fire Prevention Plans (Subset of State plan)	Y - 1		Yes		Bushfire	Preparedness, Prevention
Rail	V/Line	Fire and Emergency Plans					All	
Schools	VRQA	Bushfire preparedness guidelines for (independent) schools	N/a	Tactical	N/a	No	Bushfire	Preparedness

www.bawbawshire.vic.gov.au Page 64 of 77

Attachment E - Fire Access Roads

The following Fire Access Roads listing have been taken from the Municipal Fire Prevention Plan (MFPP) and are to be reviewed as part of the Gippsland RSFMPC Risk Management Strategy 7 - Critical roads and related infrastructure identified across Gippsland and appropriate treatments identified in MFMP's. Strategy 7 recognises that Gippsland's roads are valuable in the prevention, suppression of, and recovery from bushfires.

In maintaining a consistent approach with the RSFMP one of the "outcomes" of the MFMP is to identify and review existing fuel management breaks, control lines and fire access roads networks.

Area	Access Road Name	Access for	Maintained
Trafalgar Tip area	Formed road behind the Trafalgar Tip between Giles Road and Old Thorpdale Road.	Tanker	Annually
Willow Grove	Cervi Road	Tanker	Annually
All DELWP Fire Access Roads	Refer Map Baw Baw Shire Fire Infrastructure (Attachment E)	Heavy Medium Light	Annually

Fire access roads/tracks are constructed and/or maintained expressly for fire management purposes to ensure they;

- provide safe and secure access for authorised vehicles;
- provide access to high fire risk areas;
- provide a link between established routes to reduce travel times for fire fighting vehicles;
- provide a safe and adequate means of escape or alternative means of escape for persons residing in the area.

Fire access roads facilitate a rapid and concentrated response to areas where it will be critical to enable the early containment of an outbreak of fire and where road access is limited or off-road operation of two-wheel drive fire fighting vehicles would be difficult.

Where fire access roads are identified for construction or maintenance, the MFMPC shall adopt a priority listing and applications made for accordingly by the MFPO. The Fire Access Road Subsidy Scheme (FARSS) is administered by CFA and is a State funded subsidy scheme. Subsidies are available for municipalities for the construction and maintenance of fire access roads or construction of static water supplies. Funding is provided annually.

Attachment F - Static Water Supplies

Adequate water supply for the purpose of firefighting is integral to planning for fire suppression. Static water supplies have been provided at various sites for the purposes of water supply for fires.

The sites currently with static water supplies are:

CFA Sites	Water Supply Size	Location	CFA Fitting Yes/No
Aberfeldy	45,000 Lt	Aberfeldy Fire Station	Yes
Athlone	45,000 Lt	Athlone Hall	Yes
Cloverlea	22,700 Lt	Cloverlea School	Yes
Hill End	45,000 Lt	Hill End Hall	Yes
Jindivick	22,700 Lt	Jindivick Hall	Yes
Labertouche	45,000 Lt	Labertouche Fire Station	Yes
Seaview	45,000 Lt	Seaview Hall	Yes
South Drouin	45,000 Lt	South Drouin Fire Station	Yes
Tanjil Bren	45,000 Lt	Township, Carpark Reserve	Yes
Trida	22,700 Lt	Trida Fire Station	Yes
Walhalla	45,000 Lt	Bus Turn Around	Yes
Rawson	45,000 Lt	Alan Croxford Memorial Reserve	Yes
North Nilma	60,000 Lt	Nilma North Fire Station	Yes
Noojee	20,000 Lt	Noojee Fire Station	Yes

All DELWP Water Points	Refer Map 7, Attachment C
------------------------	---------------------------

Rural water supplies can also be derived from;

- water supply from nearby town supplies;
- hydrants on water mains from storage reservoirs to town reticulation;
- permanent rivers or streams;
- farm dams or reserved firefighting dams;
- static water supplies (tanks); and
- reservoirs.

Attachment G - Fuel Management Break Systems

The roads listed below are the current CFA/ Baw Baw Shire Council fuel management breaks and are being reviewed as part of the Gippsland RSFMPC Risk Management Strategy 7 - Critical roads and related infrastructure identified across Gippsland and appropriate treatments identified in MFMP's. Strategy 7 recognises that Gippsland's roads are valuable in the prevention, suppression of, and recovery from bushfires.

In maintaining a consistent approach with the RSFMP one of the "outcomes" of this MFMP is to identify and review existing fuel management breaks, control lines and fire access roads networks.

A Fuel management break is a feature, usually linear, where vegetation has been modified by planned burning or other means. A fuel management break may be a road or run parallel with a road or it may be within the landscape.

The first stage of achieving the outcome has been led by CFA and Gippsland Councils which has looked at all roads within municipalities to establish a Gippsland Region standardised road identification and classification process.

Baw Baw Shire roads listed in the following tables were classified using a values base. The roads are therefore classified in the table as either;

- nationally significant roads;
- state significant roads;
- · regionally significant roads; or
- municipally significant roads.

Road Name	Section	Responsible	Road
		Agency	Classification
Alcorn Road (Labertouche)	Labertouche Road to School	BBSC	Municipal
	Road		
Allambee-Childers Road	Yarragon-Leongatha Road to	BBSC	Municipal
(Yarragon South to Childers)	Childers-Thorpdale Road		
Brandy Creek Road	Full length	Vic Roads	National
Burnt Store Road (Lardner to	Lardners Track to Main South	BBSC	Municipal
Drouin South)	Road		
Childers-Thorpdale Road	Allambee-Childers Road to	BBSC	Municipal
(Thorpdale to Childers)	Mirboo North-Trafalgar Road		
Coalville Road (Narracan)	Narracan Connection Road to	BBSC	Regional
	Municipal Boundary (south		
	boundary of 689 Coalville Road)		
Cowwarr Road (Boola to	Tyers- Walhalla Road to	BBSC	Regional
Toongabbie)	Bruntons Bridge Road		
Cowwarr-Walhalla Road	Bruntons Bridge Road to	BBSC	Regional
(Toongabbie)	Municipal Boundary		
Darnum-Shady Creek Road	Stuhrs Road to Yarragon-Shady	BBSC	Municipal
(Darnum to Shady Creek)	Creek Road		
Drouin-Korumburra Road (Main	Full length (within municipality)	Vic Roads	Regional
South Road; Drouin Road;			
Ranceby Road))			
Drouin-Warragul Road (Princes	Full length (within municipality)	Vic Roads	Regional
Way & Queen Street)			

Road Name	Section	Responsible Agency	Road Classification
East West Road (Warragul South	Lardners Track to Korumburra-	BBSC	Municipal
to Warragul)	Warragul Road		
Forest Road (Labertouche)	School Road to McDonalds Road	BBSC	Municipal
Gardner And Holman Road	Longwarry Road to Lye and	BBSC	Municipal
(Drouin to Drouin South)	Dixon Road		
Grand Ridge Road (Seaview to	Warragul-Korumburra Road to	BBSC	Regional
Trida)	Allmans Road		
Hamiltons Road (Lardner to	Lardners Track to Warragul-	BBSC	Municipal
Warragul South)	Korumburra Road		
Hazeldean Road (Yarragon to	Princes Freeway to Warragul-	BBSC	Regional
Ellinbank)	Korumburra Road		
Hunter Road (Tanjil South)	Moe-Walhalla Road to Anderson Road	BBSC	Municipal
Invermay Road East Road (Athlone to Drouin South)	Drouin-Korumburra Road to Main South Road	BBSC	Municipal
Invermay Road West Road (Ripplebrook to Athlone)	Westernport Road to Drouin- Korumburra Road	BBSC	Municipal
Jacksons Track (Labertouche to Jindivick)	Labertouche Road to Jindivick- Neerim South Road	BBSC	Regional
Jindivick-Neerim South Road	Jacksons Track to Main Neerim	BBSC	Regional
(Jindivick to Neerim South)	Road		i i i i i i i i i i i i i i i i i i i
Koo Wee Rup-Longwarry Road	Full length (within municipality)	Vic Roads	Municipal
(Modella Road; Kennedy Street;			
Princes Avenue; Sand Road)			
Korumburra-Warragul Road	Full length (within municipality)	Vic Roads	Municipal
(Howitt Street; Alfred Street)			
Labertouche Road (Labertouche)	Middleton Road to Alcorn Road	BBSC	Municipal
Labertouche Road (Longwarry	Princes Way to Jacksons Track	BBSC	Regional
North to Labertouche)			
Lardners Track (Lardner)	Burnt Store Road to Hamiltons Road	BBSC	Municipal
Lardners Track (Warragul South to Warragul)	East West Road to Princes Way	BBSC	Municipal
Longwarry Road (Drouin)	Drouin-Longwarry Road to Princes Way	BBSC	Municipal
Longwarry-Drouin Road (Flinders Road; Mackay Street; Wellwood Road)	Full length (within municipality)	Vic Roads	Regional
Lye and Dixon Road (Ripplebrook)	Gardner And Holman Road to Westernport Road	BBSC	Municipal
Main Jindivick Road (Jindivick)	Main Neerim Road to Jacksons Track	BBSC	Municipal
Main Neerim Road	Full length	Vic Roads	State
Main South Road	From Drouin South to Poowong	Vic Roads	Regional
Main South Road (Drouin South to Poowong East)	Westernport Road to Waterfall Road	BBSC	Municipal

Road Name	Section	Responsible Agency	Road Classification
McDonald Road (Labertouche)	Forest Road to Jacksons Track	BBSC	Municipal
McDonalds Track (Narracan)	Morwell-Thorpdale Road to Narracan Connection Road	BBSC	Municipal
McDonalds Track (Seaview to Allambee)	Grand Ridge Road to Yarragon- Leongatha Road	BBSC	Municipal
Middleton Road (Labertouche)	Morrison Road to Labertouche Road	BBSC	Municipal
Mirboo North-Trafalgar Road (Contingent Street; Ashby Street)	Full length (within municipality)	Vic Roads	Regional
Moe-Rawson Road	Full length (within municipality)	Vic Roads	Municipal
Moe-Willow Grove Road	Full length (within municipality)	Vic Roads	Regional
Morrison Road (Longwarry North to Labertouche)	Princes Way to Middleton Road	BBSC	Municipal
Mount Baw Baw Tourist Road (Mt Baw Baw Road)	Full length (within municipality)	Vic Roads	Regional
Narracan Connection Road (Narracan)	Mirboo North-Trafalgar Road to Coalville Road	BBSC	Regional
Narracan Connection Road (Narracan)	Coalville Road to McDonalds Track	BBSC	Municipal
Nilma-Shady Creek Road (Nilma North)	Bloomfield Road to Stuhrs Road	BBSC	Municipal
Old Sale Road	Princes Way to Main Neerim Road	Vic Roads	State
Old Sale Road (Drouin West to Westbury)	Main Neerim Road to Prudens Track	BBSC	State
Princes Highway East (Princes Freeway)	Full length (within municipality)	Vic Roads	State
Princes Way (Longwarry North to Drouin West)	400m west of Morrison Road to Old Sale Road	BBSC	State
Prudens Track (Westbury)	Old Sale Road to Moe-Rawson Road	BBSC	State
Sand Road (Longwarry)	Princes Way to Princes Freeway	BBSC	Municipal
School Road (Labertouche)	Alcorn Road to Forest Road	BBSC	Municipal
South Face Road	Thomson Valley Road to Mount Baw Baw Tourist Road	BBSC (1 June to 30 September) DELWP (1 October to 31 May)	Regional
Stuhrs Road (Darnum)	Nilma-Shady Creek Road to Darnum-Shady Creek Road	BBSC	Municipal
Thomson Dam Access Road (Thomson)	Thomson Valley Road to Walhalla Road	BBSC	State
Tyers-Thomson Valley Road (Walhalla-Tyers Road)	Full length (within municipality)	Vic Roads	Regional
Walhalla Road	Tyers Thomson Valley Road to Walhalla	Vic Roads	State
Walhalla Road (Thomson to Toombon)	Thomson Dam Access Road to Selma Track	BBSC	State

Road Name	Section	Responsible Agency	Road Classification
Walhalla Road (Walhalla to	Telecom Track (Walhalla	BBSC	Regional
Thomson)	Township) to Thomson Dam		
	Access Road		
Warragul-Leongatha Road	Warragul-Korumburra Road to	BBSC	Regional
(Ellinbank to Seaview)	Grand Ridge Road		
Westernport Road	Full length (within municipality)	Vic Roads	State
Willow Grove Road (Seven Mile	Full length (within municipality)	Vic Roads	State
Road; Waterloo Road)			
Yarra Junction-Noojee Road	Full length (within municipality)	Vic Roads	Regional
Yarragon-Leongatha (Allambee	McDonalds Track to Cameron	BBSC	Regional
Reserve to Hallston)	And Johnsons Road		
Yarragon-Leongatha (Yarragon	Allambee-Childers Road to	BBSC	Municipal
South to Allambee Reserve)	McDonalds Track		
Yarragon-Leongatha (Yarragon	Princes Hwy to Allambee-	BBSC	Regional
to Yarragon south)	Childers Road		
Yarragon-Shady Creek Road	Darnum-Shady Creek Road to	BBSC	Municipal
(Shady Creek)	Old Sale Road		

Identified treatments may vary to any given part of a road and may be applied with consideration to such factors as vegetation and identified level of risk, geography and seasonal influences.

Roads will also be identified as requiring a service level of "Heavy" or "Medium" in terms of vehicle traffic.

DELWP Permanent Fuel Breaks and Slashed Breaks

Current DELWP Strategic Fuel Breaks	Refer Attachment C – Map 7
-------------------------------------	----------------------------

Attachment H – MFMPC Membership and Stakeholder Distribution List

MFMPC Membership Agency/Organisation	Generic Representative Position
Baw Baw Shire Council	Municipal Fire Prevention Officer
Baw Baw Shire Council	Road Network Coordinator
CFA	Operations Officer - District 9
	Baw Baw Catchment
CFA Volunteer Group Delegates	Baw Baw Group
DELWP	Fire Management Officer - Noojee
	Fire Management Officer - Erica
HVP	Gippsland Risk Manager
Mount Baw Baw Alpine Resort	CEO
VicRoads	Team Leader Program Delivery
Gippsland Water	Emergency Management & Security Co-ordinator
Melbourne Water	Senior Fire Manager, Civil and Strategic Asset
	Management
V/Line	Engineer Manager Track & Civil
AusNet Services	Senior Network Service Representative - Eastern
	Region
Victoria Police	Regional Emergency Management Inspector
	Eastern Region
External Stakeholders	Can view the MFMP on the Baw Baw Shire Council
	Website.

Attachment I - Glossary

Term	Description
Acceptable risk	The level of potential losses that a society or community considers acceptable, given
/ recoptable nex	existing social, economic, political, cultural, technical and environmental conditions.
Assets and	Recognised features of the built, natural and cultural environments. Built assets may
values ⁸	include buildings, roads and bridges, structures managed by utility and service
	providers or recognised features of private land, such as houses and property, stock
	and crops and associated buildings and equipment. Natural assets may include
	forest produce, forest regeneration, conservation values including vegetation types,
	fauna, air and water catchments. Cultural values may include recreational,
	indigenous, historical, archaeological and landscape values.
Assumption	A conclusion that is reached based on the information available at the time.
Bushfire	A general term used to describe a fire in vegetation.
Combustible	A gas that will burn when it is within its flammability range.
gas	
Combustible	A liquid that has a flash point above 61° C.
liquid	
Combustion	Rapid oxidation of fuels producing heat, and often light.
Community	A group of people with a commonality of association and generally defined by
	location, shared experience or function.
Community	A process that seeks to develop and implement strategies and activities for disaster
based disaster	preparedness (and often risk reduction) that is locally appropriate and locally
risk	'owned'.
management	
Consequence	Impact of an event.
Control Line Critical	See Fireline Critical infrastructure includes these services physical facilities supply obgins
infrastructure	Critical infrastructure includes those services, physical facilities, supply chains, information technologies and communication networks that, if destroyed, degraded
Illiastractare	or rendered unavailable for an extended period would significantly impact on the
	social or economic well-being of the community including;
	• telecommunications;
	electrical power systems;
	gas and oil storage and transportation;
	banking and finance;
	transportation; and
	water supply systems (and sewerage).
	Adapted from Critical Infrastructure Advisory Council (CIAC).
Detection	A system of fixed apparatus, normally part of an automatic fire alarm system in which
system	fire detectors, control equipment and indicating equipment are employed for
	automatically detecting fire and initiating other action as arranged.
Detector (fire)	A device which gives a signal in response to a change in the ambient conditions in
	the vicinity or within the range of a detector, due to a fire.
Elements at risk	The population, buildings and civil engineering works, economic activities, public
_	services and infrastructure etc. exposed to sources of risk.
Emergency	An event, actual, or imminent that endangers or threatens to endanger life, property
	or the environment, and that requires a significant and coordinated response.
Essential service	A service (including the supply of goods) provided by the;

⁸ Code of Practice for Emergency Management on Public Land

Term	Description	
(Essential	electricity industry;	
Services	gas industry;	
Commission Act	gas madstry,ports industry;	
2001)	grain handling industry;	
2001)	• rail industry;	
	water industry; and	
	 any other industry prescribed for the purpose of this definition. 	
Event	Occurrence of a particular set of circumstances. An incident or situation that occurs	
Everit	in a particular place during a particular interval of time.	
Fire	Comes under the definition of an Emergency. The EM Act defines 'emergency' as "the	
FIIE	actual or imminent occurrence of an event which in any way endangers or threatens	
	, ,	
	to endanger the safety or health of any person in Victoria or which destroys or	
	damages, or threatens to destroy or damage, any property in Victoria or in any way	
	endangers or threatens to endanger the environment or an element of the environment in Victoria, including, without limiting the generality of the foregoing and	
	specific to integrated fire management and therefore includes;	
	a fire;	
	an explosion;a road accident or any other accident; or	
	 a disruption. 	
Fire Access	A track constructed and/or maintained expressly for fire management purposes.	
Track	A track constructed anator maintained expressly for the management purposes.	
Fireline	A natural or constructed barrier or treated fire edge used in fire suppression and	
111011110	prescribed burning to limit the spread of fire.	
Frequency	A measure of the number of occurrences per unit of time.	
Fuel	Modification of fuels by prescribed burning, or other means. (AFAC)	
Management	Modification of radio by prosonibod barriing, or other means. (Ar Ac)	
Hazard	A source of potential harm or situation with a potential to cause loss. A potentially	
Tidzara	damaging physical event that may cause loss of life or injury, property damage,	
	social and economic disruption or environmental degradation.	
Impact	See consequence.	
Leadership	A subgroup of the broader committee comprising the risk category, technical	
group	knowledge and experience.	
Likelihood	Used as a general description of probability or frequency. Can be expressed	
LIKOIII 1004	qualitatively or quantitatively.	
Loss	Any negative consequence or adverse effect – financial or otherwise.	
Mitigation	Measures taken in advance of a disaster, aimed at decreasing or eliminating its	
	impact on society and environment.	
Monitor	To check, supervise, critically observe or measure the progress of an activity, action	
	or system on a regular basis in order to identify change from the performance level	
	required or expected.	
Organisation	Group of people and facilities with an arrangement of responsibilities, authorities and	
	relationships.	
Practicable ⁹	What is realistic to achieve in the context of:	
TACIOGNIC	the severity of the hazard or risk in question;	
	- and dovoing of the hazara of how in question,	

⁹ Dangerous Goods (Storage and Handling) Regulations 2000

Term	Description
	the state of knowledge about that hazard or risk and any ways of removing or
	mitigating that hazard or risk;
	 the availability and suitability of ways to remove or mitigate that hazard or risk;
	and
	the cost of removing or mitigating that hazard or risk.
Preparedness	Arrangements to ensure that in the event of an emergency all those resources and
	services that are needed to cope with the effects can be efficiently mobilised and
	deployed.
Prevention	Regulatory and physical measures to ensure that emergencies are prevented or their
	effects mitigated.
Probability	A measure of the chance of occurrence expressed as a number between 0 and 10.
	'Frequency' or 'likelihood' rather than 'probability' may be used in describing risk. The
	likelihood of a specific outcome as measured by the ratio of specific outcomes to the
	total number of possible outcomes. Probability is expressed as a number between
	zero and unity, zero indicating an impossible outcome and unity indicating an
	outcome that is certain. Probabilities are commonly expressed in terms of
	percentage.
Recovery	The coordinated process of supporting emergency affected communities in the
	reconstruction of the physical infrastructure and restoration of emotional, social,
	economic and physical wellbeing.
Residual risk	Risk remaining after implementation of risk treatment.
Resilience	The capacity of a system, community or society potentially exposed to hazards to
	adapt, by resisting or changing in order to reach and Maintain an acceptable level of
	functioning and Structure. This is determined by the degree to which the social
	system is capable of organizing itself to increase its capacity for learning from past
D	disasters for better future protection and to improve risk reduction measures.
Response	Actions taken in anticipation of, during and immediately after an emergency, to
	ensure its effects are minimised and that people affected are given immediate relief
Risk	and support. The chance of something happening that will have an impact on objectives.
KISK	The probability of harmful consequences resulting from interaction between natural
	or human-induced hazards and vulnerable condition.
Risk analysis	Systematic process to understand the nature of, and deduce, the level of risk.
Risk assessment	The overall process of risk identification, analysis and evaluation
Risk criteria	Terms of reference by which the significance of risk is assessed.
Risk evaluation	Process of comparing the level of risk against risk criteria.
Risk	The process of determining what, where, when, why and how something could
identification	happen.
Risk	The culture, process and Structures that are directed towards realising potential
management	opportunities whilst managing adverse effects.
Risk	The systematic application of management of policies, procedures and practices to
management	the tasks of communicating, establishing the context, identifying, analysing,
process	evaluating, treating, monitoring and reviewing risk.
Risk reduction	Actions taken to lessen the likelihood, negative consequences, or both, associated
	with a risk.
Risk register	A listing of risk Statements describing sources of risk and elements at risk, with
	assigned consequences, likelihoods and levels of risk.
1	

Term	Description	
Risk treatment	Process of selection and implementation of measures to modify risk. The term 'risk	
	treatment' is sometimes used for the measures themselves.	
Smoke alarm	A device which is activated by the presence of smoke and sounds an alarm.	
Smoke Detector	A device which is sensitive to the presence of smoke.	
Source of risk	Source of potential harm.	
Stakeholders	Those people and organisations who may affect, be affected by, or perceive themselves to be affected by a decision, activity or risk.	
Structures	Any building, industrial plant, erection, edifice, wall, chimney, fence, bridge, dam, reservoir, wharf, jetty, earth works, reclamation, ship, floating structure, or tunneling works.	
Susceptibility	The potential to be affected by loss.	
Tolerable Risk	A risk within a range that society can live with so as to secure certain net benefits. It is the range of risk regarded as non-negligible and needing to be kept under review and reduced further if possible.	
Treatment	An existing process, policy, device, practice or other action that acts to minimise negative risk or enhance positive opportunities. The word control may also be applied to a process designed to provide reasonable assurance regarding the achievement of objectives.	
Treatment (adequacy) assessment	Systematic review of processes to ensure that controls are Still effective and appropriate.	
Vulnerability	The conditions determined by physical, social, economic and environmental factors or processes, which increase the susceptibility of a community to the impact of hazards.	
Vulnerable people (DHS definition)	Those living in high bushfire risk areas and who are unable to make an independent decision, including due to cognitive impairment; physically dependant and totally reliant on in home personal care and support; and people who live alone and are geographically and socially isolated with no co-resident carer or family.	

Attachment J - Acronyms

Acronyms	Definition	
BCA	Building Code of Australia	
CFA	Country Fire Authority	
CIG	Community Information Guide (formerly named Township Protection Plan)	
DEECD	Department of Education and Early Child Development	
DHHS	Department of Health & Human Services	
DELWP	Department of Environment Land, Water & Planning	
FOP	Fire Operations Plan	
HAZMAT	Hazardous Material	
HVP	Hancock Victorian Plantations	
IFMP	Integrated Fire Management Planning	
LGA	Local Government Area	
MAV	Municipal Association Victoria	
MEMP	Municipal Emergency Management Plan	
MEMPC	Municipal Emergency Management Planning Committee	
MFMP	Municipal Fire Management Plan	
MFMPC	Municipal Fire Management Planning Committee	
MFPO	Municipal Fire Prevention Officer	
MFPP	Municipal Fire Prevention Plan	
NSP/PLR	Neighbourhood Safer Place/Place of Last Resort	
PIP	Pre-Incident Plan	
PPRR	Prevention Preparedness Response Recovery	
RSFMP	Regional Strategic Fire Management Plan	
RSFMPC	Regional Strategic Fire Management Planning Committee	
VFF	Victorian Farmers Federation	
VFRR	Victorian Fire Risk Register	
VicPol	Victoria Police	
VICSES	Victoria State Emergency Service	

Attachment K - References

Document Originator	Reference Title
Australian Bureau of Statistics	Australian Bureau of Statistics – Census Data 2006, 2011, 2014
State Government	Building Act 1993
COAG	Building Code of Australia (BCA) 1990, Building Regulations 1994
Fire Services Commissioner	Building New Foundations
Victoria	Building New Foundations
State Government	Building Regulations 2006
Fire Services Commissioner	Bushfire Safety Policy 2010
Victoria	Businine Surety Folicy 2010
Fire Services Commissioner	Bushfire Safety Policy Framework 2010
Victoria	Basimire darety rolley framework 2010
CFA	Caravan Park Fire Safety 2012
VicRoads	Code of Practice for Fire Prevention on Declared Roads
DELWP	Code of Practise for Bushfire Management on Public Land 2012
Fire Services Commissioner	Community Refuge Policy
Victoria	
State Government	Country Fire Authority Act 1958, CFA Regulations 1992
State Government	Dangerous Goods Regulations 2000
State Government	Electrical Safety Act 1998
State Government	Emergency Management Act 1986
State Government	Emergency Management Act 2013
State Government	Emergency Management Manual Victoria
Building Commissioner	Essential Services Measures Maintenance Manual
State Government	Fire Services Commissioner Act 2010
State Government	Flora and Fauna Act 1988
State Government	Forests Act 1958
State Government	Health & Safety Act 2008
SFMPC	Integrated Fire Management Planning Framework
SFMPC	Integrated Fire Management Planning Guide 2010
AS/NZS	ISO 310000: 2009
State Government	Living with fire - Victoria's Bushfire Strategy
CFA	Making Victoria Fire ready (Implementing Governments response to
	2009 VBRC)
Baw Baw Shire Council	Municipal Emergency Management Plan
Baw Baw Shire Council	Municipal Fire Prevention Plan
State Government	National Parks Act 1975
State Government	Planning and Environment Act 1987
Fire Services Commissioner	Reform Action Plan 2011
Victoria	
State Government	Road Management Act 2004
CFA	Roadside Fire Management Guidelines (2005)
State Government	State Conservation Strategy 1987
SFMPC	State Fire Management Strategy 2009
AusNet Services	VEM Hazard Tree and 56M Assessment Procedure
CFA	VFRR Exports, Reports & Handouts
VicRoads	VicRoads 1085 Code of Practice